MADISON COUNTY ROAD DEPARTMENT

NOVEMBER 2016

MONTHLY REPORT

Work Planned for Last Month

Month of: November 2016

Pothole Repair

Cane Creek Rd, Mcmillon Rd, Harvey Crossing Rd, Ercy Shell Rd, Old Hwy 16, Cauthen Rd, North Livingston Rd, Providence Dr, Stokes Rd, Village Cir, Rocky Hill Rd, Smith Carr Rd, Cox Ferry Rd, Doyle Rd, Sutherland Rd, Charles St and Greens Crossing Rd.

Grade Roads

Ratliff Rd. Bardin Rd, Cotton Blossom Rd, Firetower Rd, Gluckstadt Rd, Munich Dr, Russum Rd, Mt Zion Rd, Triplett Rd, Mullinville Rd, Battmore Rd and Virlilia Rd.

Paved Roads

Blackberry Creek Rd and Madison County Parking Lots

Dig Out Repair

Muscadine Path, Stribling Rd, Calhoun Pkwy, Stout Rd and Church Rd

Crack Sealer

Ratliff Ferry Rd, Dover Ln and Stribling Rd

Sign Installations

Ramage Rd, Catlett Rd, Burrell Rd, Old Hwy 51, Stokes Rd, Virlilia Rd, Way Cir, Robinson Springs Rd, Germantown Rd, Stump Bridge Rd, Mcdonald Rd, Branson Ln, Cain Rd, Church Rd and Riley Williams Rd.

Culvert Installations

Twelve Oaks Rd, Lottville Rd, Sharon Rd, John Day Rd, Village Cir, Virgin Mary Rd and Gunston Ct

Mowing COUNTY WIDE

Ditching

Cain Rd, Munich Dr, Permenter Rd, Mullinville Rd and Germantown Ln

Roadside Cleaning County Wide

MADISON COUNTY ROAD DEPARTMENT WORK SUMMARY BY LOCATION

MONTH OF November 2016

INDEX

POT HOLE REPAIRS

GRADE ROADS

PAVED ROADS

SIGN INSTALLATIONS

CULVERT INSTALLATIONS

MOWING

DITCHING

ROADSIDE CLEANING

EMERGENCY CALLS

Labor Hours

12.0

1.0

1.0

1.0

1.0

4.0

2.0

1.0

4.0

104.0

0.0

0.0

0.0

0.0

0.0

0.0

0.0

0.0

0.0

0.0

\$179.04

\$11.33

\$11.33

\$11.33

\$11.33

\$59.68

\$25.46

\$11.33

\$45.32

\$1,377.24

Cost Summary By Location

Report Dates 11/01/2016 11/29/2016
Location All Locations
Location Type All Location Types
District All Location Districts
Surface All Surface Types
Pavement All Pavement Types

\$1,030.00

\$95.00

\$95.00

\$95.00

\$95.00

\$3,007.50

\$190.00

\$95.00

\$285.00

\$12,641.80

Task Pot Hole Repair
Task Type All Funds
Employee All Employees
Contractor All Contractors
Fund All Funds

\$0.00

\$0.00

\$0.00

\$0.00

\$0.00

\$0.00

\$0.00

\$0.00

\$0.00

\$0.00

\$0.00

\$0.00

\$0.00

\$0.00

\$0.00

\$0.00

\$0.00

\$0.00

\$0.00

\$0.00

\$1,509.04

\$131.33

\$131.33

\$131.33

\$131.33

\$255.46

\$131.33

\$430.32

\$16,524.04

\$3,167.18

| Location | Regular | OT | Labor Cost | Eqp Cost | Mat Cost | Con Cost | Overhead | Total Cost | % |
|---------------------|---------|-----|------------|----------|------------|----------|----------|------------|-------|
| Abernathy Rd | 8.0 | 0.0 | \$119.36 | \$200.00 | \$478.95 | \$0.00 | \$0.00 | \$798.31 | 4.8% |
| Ben Luckett Rd | 3.0 | 0.0 | \$33.99 | \$75.00 | \$190.00 | \$0.00 | \$0.00 | \$298.99 | 1.8% |
| Cane Creek Rd | 1.0 | 0.0 | \$11.33 | \$25.00 | \$95.00 | \$0.00 | \$0.00 | \$131.33 | 0.8% |
| Cauthen Rd | 3.0 | 0.0 | \$33.99 | \$75.00 | \$190.00 | \$0.00 | \$0.00 | \$298.99 | 1.8% |
| Charles St. | 1.0 | 0.0 | \$11.33 | \$25.00 | \$95.00 | \$0.00 | \$0.00 | \$131.33 | 0.8% |
| Cox Ferry Rd | 2.0 | 0.0 | \$25.46 | \$40.00 | \$95.00 | \$0.00 | \$0.00 | \$160.46 | 1.0% |
| Deerfield Dr | 4.0 | 0.0 | \$50.92 | \$80.00 | \$190.00 | \$0.00 | \$0.00 | \$320.92 | 1.9% |
| Doyle Rd | 1.0 | 0.0 | . \$11.33 | \$25.00 | \$95.00 | \$0.00 | \$0.00 | \$131.33 | 0.8% |
| Ercy Shell Rd | 2.0 | 0.0 | \$22.66 | \$50.00 | \$190.00 | \$0.00 | \$0.00 | \$262.66 | 1.6% |
| Greens Crossing Rd | 2.0 | 0.0 | \$22.66 | \$50.00 | \$190.00 | \$0.00 | \$0.00 | \$262.66 | 1.6% |
| Harvey Crossing | 1.0 | 0.0 | \$12.73 | \$20.00 | \$95.00 | \$0.00 | \$0.00 | \$127.73 | 0.8% |
| Hawkins Rd | 2.0 | 0.0 | \$22.66 | \$50.00 | \$95.00 | \$0.00 | \$0.00 | \$167.66 | 1.0% |
| John Day Rd | 1.0 | 0.0 | \$11.33 | \$25.00 | \$95.00 | \$0.00 | \$0.00 | \$131.33 | 0.8% |
| Mccullough Ln | 1.0 | 0.0 | \$11.33 | \$25.00 | \$95.00 | \$0.00 | \$0.00 | \$131.33 | 0.8% |
| Mcdonald Dr | 4.0 | 0.0 | \$59.68 | \$100.00 | \$2,956.00 | \$0.00 | \$0.00 | \$3,115.68 | 18.9% |
| Mcdonald Ln | 4.0 | 0.0 | \$59.68 | \$100.00 | \$278.10 | \$0.00 | \$0.00 | \$437.78 | 2.6% |
| Mcdougal Rd | 3.0 | 0.0 | \$38.19 | \$60.00 | \$95.00 | \$0.00 | \$0.00 | \$193.19 | 1.2% |
| Mcmillon Rd | 9.0 | 0.0 | \$130.69 | \$225.00 | \$347.35 | \$0.00 | \$0.00 | \$703.04 | 4.3% |
| Middle Rd | 3.0 | 0.0 | \$38.19 | \$60.00 | \$190.00 | \$0.00 | \$0.00 | \$288.19 | 1.7% |
| Mt Pilgrim Rd | 4.0 | 0.0 | \$45.32 | \$100.00 | \$285.00 | \$0.00 | \$0.00 | \$430.32 | 2.6% |
| North Livingston Rd | 1.0 | 0.0 | \$11.33 | \$25.00 | \$95.00 | \$0.00 | \$0.00 | \$131.33 | 0.8% |
| Old Hwy 16 | 1.0 | 0.0 | \$11.33 | \$25.00 | \$95.00 | \$0.00 | \$0.00 | \$131.33 | 0.8% |
| Pat Luckett Rd | 1.0 | 0.0 | \$11.33 | \$25.00 | \$95.00 | \$0.00 | \$0.00 | \$131.33 | 0.8% |
| Providence Dr | 4.0 | 0.0 | \$50.92 | \$80.00 | \$190.00 | \$0.00 | \$0.00 | \$320.92 | 1.9% |
| Richton Rd | 8.0 | 0.0 | \$119.36 | \$200.00 | \$648.90 | \$0.00 | \$0.00 | \$968.26 | 5.9% |
| Rocky Hill Rd | 3.0 | 0.0 | \$33.99 | \$75.00 | \$190.00 | \$0.00 | \$0.00 | \$298.99 | 1.8% |

\$300.00

\$25.00

\$25.00

\$25.00

\$25.00

\$40.00

\$25.00

\$100.00

\$2,505.00

\$100.00

35

Shady Grove Rd

Sulphur Springs Rd

Smith Carr Rd

Sutherland Rd

Virgin Mary Rd

Stokes Rd

Tyler Ln

Village Cir

Walnut Rd

Locations:

9.1%

0.8%

0.8%

0.8%

0.8%

19.2%

1.5%

0.8%

2.6%

WORK SUMMARY LOCATION **MONTH OF November 2016 GRADE ROADS**

Cost Summary By Location

18

136.0

0.0

\$2,136.24

Report Dates 11/01/2016 11/29/2016
Location All Locations
Location Type All Location Types
District All Location Districts
Surface All Surface Types
Pavement All Pavement Types

Task Grade Road
Task Type All Funds
Employee All Employees
Contractor All Contractors
Fund All Funds

\$0.00

\$9,303.28

| | Labor Ho | urs | | | | | | | |
|--|----------|-----|------------|------------|----------|----------|----------|-------------------|-------|
| Location | Regular | OT | Labor Cost | Eqp Cost | Mat Cost | Con Cost | Overhead | Total Cost | % |
| Bardin Rd | 2.0 | 0.0 | \$29.76 | \$80.00 | \$0.00 | \$0.00 | \$0.00 | \$109.76 | 1.2% |
| Battmore Rd | 2.0 | 0.0 | \$29.76 | \$80.00 | \$0.00 | \$0.00 | \$0.00 | \$109.76 | 1.2% |
| Burrell Rd | 24.0 | 0.0 | \$349.92 | \$1,487.04 | \$0.00 | \$0.00 | \$0.00 | \$1,836.96 | 19.7% |
| Cotton Blossom Ln | 8.0 | 0.0 | \$119.04 | \$320.00 | \$0.00 | \$0.00 | \$0.00 | \$439.04 | 4.7% |
| Firetower Rd | 16.0 | 0.0 | \$234.00 | \$620.00 | \$0.00 | \$0.00 | \$0.00 | \$854.00 | 9.2% |
| Free Union Rd | 8.0 | 0.0 | \$126.00 | \$620.00 | \$0.00 | \$0.00 | \$0.00 | \$746.00 | 8.0% |
| Gluckstadt Rd | 4.0 | 0.0 | \$72.00 | \$160.00 | \$0.00 | \$0.00 | \$0.00 | \$232.00 | 2.5% |
| Madison County Parking Lot(Fast Pack Bld | 2.0 | 0.0 | \$29.76 | \$80.00 | \$0.00 | \$0.00 | \$0.00 | \$109.76 | 1.2% |
| Middleton Rd | 2.0 | 0.0 | \$29.76 | \$80.00 | \$0.00 | \$0.00 | \$0.00 | \$109.76 | 1.2% |
| Mt Zion Rd | 16.0 | 0.0 | \$234.00 | \$820.00 | \$0.00 | \$0.00 | \$0.00 | \$1,054.00 | 11.3% |
| Mullinville Rd | 8.0 | 0.0 | \$200.40 | \$640.00 | \$0.00 | \$0.00 | \$0.00 | \$840.40 | 9.0% |
| Munich Dr | 12.0 | 0.0 | \$209.76 | \$420.00 | \$0.00 | \$0.00 | \$0.00 | \$629.76 | 6.8% |
| Ratliff Rd | 2.0 | 0.0 | \$29.76 | \$80.00 | \$0.00 | \$0.00 | \$0.00 | \$109.76 | 1.2% |
| Rocky Hill Rd | 4.0 | 0.0 | \$54.00 | \$320.00 | \$0.00 | \$0.00 | \$0.00 | \$374.00 | 4.0% |
| Russum Rd | 2.0 | 0.0 | \$29.76 | \$80.00 | \$0.00 | \$0.00 | \$0.00 | \$109.76 | 1.2% |
| Stout Rd | 4.0 | 0.0 | \$72.00 | \$160.00 | \$0.00 | \$0.00 | \$0.00 | \$232.00 | 2.5% |
| Triplett Rd | 2.0 | 0.0 | \$29.76 | \$80.00 | \$0.00 | \$0.00 | \$0.00 | \$109.76 | 1.2% |
| Virlilia Rd | 18.0 | 0.0 | \$256.80 | \$1,040.00 | \$0.00 | \$0.00 | \$0.00 | \$1,296.80 | 13.9% |

\$7,167.04

\$0.00

\$0.00

Locations:

Cost Summary By Location

Report Dates 11/01/2016 11/29/2016
Location All Locations
Location Type All Location Types
District All Location Districts
Surface All Surface Types
Pavement All Pavement Types

Task Grading & Ditching
Task Type All Funds
Employee All Employees
Contractor All Contractors
Fund All Funds

| | | Labor Ho | urs | | | | | | | |
|------------------|---------------------------|----------|-----|------------|------------|----------|----------|----------|------------|-------|
| Location | | Regular | OT | Labor Cost | Eqp Cost | Mat Cost | Con Cost | Overhead | Total Cost | % |
| Cain Rd | | 16.0 | 0.0 | \$224.00 | \$1,280.00 | \$0.00 | \$0.00 | \$0.00 | \$1,504.00 | 17.6% |
| Camden Rd | | 4.0 | 0.0 | \$54.00 | \$100.00 | \$0.00 | \$0.00 | \$0.00 | \$154.00 | 1.8% |
| Firetower Rd | | 30.5 | 0.0 | \$455.34 | \$1,505.00 | \$0.00 | \$0.00 | \$0.00 | \$1,960.34 | 23.0% |
| Free Union Rd | | 16.0 | 0.0 | \$308.40 | \$840.00 | \$0.00 | \$0.00 | \$0.00 | \$1,148.40 | 13.5% |
| Germantown Ln | | 16.0 | 0.0 | \$294.72 | \$560.00 | \$0.00 | \$0.00 | \$0.00 | \$854.72 | 10.0% |
| Madison County P | Parking Lot(Fast Pack Bld | 8.0 | 0.0 | \$144.00 | \$640.00 | \$0.00 | \$0.00 | \$0.00 | \$784.00 | 9.2% |
| Mt Zion Rd | | 8.0 | 0.0 | \$144.00 | \$640.00 | \$0.00 | \$0.00 | \$0.00 | \$784.00 | 9.2% |
| Mullinville Rd | | 16.0 | 0.0 | \$227.04 | \$400.00 | \$0.00 | \$0.00 | \$0.00 | \$627.04 | 7.4% |
| Yard | | 8.0 | 0.0 | \$94.80 | \$618.00 | \$0.00 | \$0.00 | \$0.00 | \$712.80 | 8.4% |
| Locations: | 9 | 122.5 | 0.0 | \$1,946.30 | \$6,583.00 | \$0.00 | \$0.00 | \$0.00 | \$8,529.30 | |

Cost Summary By Location

Report Dates 11/01/2016 11/29/2016 Location All Locations Location Type All Location Types District All Location Districts Surface All Surface Types Pavement All Pavement Types

Task Spread Gravel Task Type All Funds Employee All Employees Contractor All Contractors Fund All Funds

| Labor Ho | ırs |
|----------|-----|
| Regular | OT |

| Location | | Regular | OT | Labor Cost | Eqp Cost | Mat Cost | Con Cost | Overhead | Total Cost | % |
|--------------|---|---------|-----|------------|----------|----------|----------|----------|-------------------|-------|
| Firetower Rd | | 4.0 | 0.0 | \$52.96 | \$300.00 | \$504.00 | \$0.00 | \$0.00 | \$856.96 | 61.7% |
| Goodloe Rd | | 4.0 | 0.0 | \$52.96 | \$300.00 | \$180.00 | \$0.00 | \$0.00 | \$532.96 | 38.3% |
| Locations: | 2 | 8.0 | 0.0 | \$105.92 | \$600.00 | \$684.00 | \$0.00 | \$0.00 | \$1,389.92 | |

Cost Summary By Location

Report Dates 11/01/2016 11/29/2016
Location All Locations
Location Type All Location Types
District All Location Districts
Surface All Surface Types
Pavement All Pavement Types

Task Type All Funds
Employee All Employees
Contractor All Contractors
Fund All Funds

Labor Hours

| Location | | Regular | ОТ | Labor Cost | Eqp Cost | Mat Cost | Con Cost | Overhead | Total Cost % |
|---------------|---|---------|-----|------------|------------|----------|----------|----------|-------------------|
| Gluckstadt Rd | | 144.0 | 0.0 | \$2,410.08 | \$5,140.00 | \$0.00 | \$0.00 | \$0.00 | \$7,550.08 100.0% |
| Locations: | 1 | 144.0 | 0.0 | \$2,410.08 | \$5,140.00 | \$0.00 | \$0.00 | \$0.00 | \$7,550.08 |

WORK SUMMARY BY LOCATION **MONTH OF November 2016** PAVED ROADS

Cost Summary By Location

Report Dates 11/01/2016 11/29/2016
Location All Locations
Location Type All Location Types
District All Location Districts
Surface All Surface Types
Pavement All Pavement Types

| | | Labor Ho | urs | | | | | | | |
|------------------|---------------------------|----------|-----|------------|------------|-------------|----------|----------|-------------|-------|
| Location | | Regular | OT | Labor Cost | Eqp Cost | Mat Cost | Con Cost | Overhead | Total Cost | % |
| Blackberry Creek | Rd | 8.0 | 0.0 | \$273.20 | \$520.00 | \$12,095.05 | \$0.00 | \$0.00 | \$12,888.25 | 19.5% |
| Madison County I | Parking Lot(Fast Pack Bld | 22.0 | 0.0 | \$751.30 | \$1,430.00 | \$50,982.45 | \$0.00 | \$0.00 | \$53,163.75 | 80.5% |
| Locations: | 2 | 30.0 | 0.0 | \$1,024,50 | \$1,950.00 | \$63.077.50 | \$0.00 | \$0.00 | \$66,052,00 | |

Cost Summary By Location

Report Dates 11/01/2016 11/29/2016
Location All Locations
Location Type All Location Types
District All Location Districts
Surface All Surface Types
Pavement All Pavement Types

| | | Labor Ho | urs | | | | | | | |
|----------------|---|----------|-----|------------|------------|-------------|----------|----------|-------------|-------|
| Location | | Regular | OT | Labor Cost | Eqp Cost | Mat Cost | Con Cost | Overhead | Total Cost | % |
| Calhoun Pkwy | | 5.0 | 0.0 | \$77.25 | \$95.00 | \$3,772.45 | \$0.00 | \$0.00 | \$3,944.70 | 28.4% |
| Church Rd | | 8.0 | 0.0 | \$208.28 | \$520.00 | \$669.90 | \$0.00 | \$0.00 | \$1,398.18 | 10.1% |
| Muscadine Path | | 20.0 | 0.0 | \$520.70 | \$1,300.00 | \$2,069.65 | \$0.00 | \$0.00 | \$3,890.35 | 28.0% |
| Stout Rd | | 4.0 | 0.0 | \$136.60 | \$100.00 | \$4,260.30 | \$0.00 | \$0.00 | \$4,496.90 | 32.3% |
| Stribling Rd | | 2.0 | 0.0 | \$30.90 | \$38.00 | \$110.00 | \$0.00 | \$0.00 | \$178.90 | 1.3% |
| Locations: | 5 | 39.0 | 0.0 | \$973.73 | \$2,053.00 | \$10,882.30 | \$0.00 | \$0.00 | \$13,909.03 | |

Cost Summary By Location

Report Dates 11/01/2016 11/29/2016

Location All Locations

Location Type All Location Types

District All Location Districts

Surface All Surface Types

Pavement All Pavement Types

| | | Labor Ho | urs | | | | | | | |
|------------------|---|----------|-----|------------|------------|----------|----------|----------|------------|-------|
| Location | | Regular | OT | Labor Cost | Eqp Cost | Mat Cost | Con Cost | Overhead | Total Cost | % |
| New Castle Rd | | 64.0 | 0.0 | \$839.28 | \$1,880.00 | \$0.00 | \$0.00 | \$0.00 | \$2,719.28 | 38.9% |
| Ratliff Ferry Rd | | 60.0 | 0.0 | \$802.72 | \$1,620.00 | \$0.00 | \$0.00 | \$0.00 | \$2,422.72 | 34.7% |
| Stribling Rd | | 9.0 | 0.0 | \$116.94 | \$225.00 | \$0.00 | \$0.00 | \$0.00 | \$341.94 | 4.9% |
| Yard | | 16.0 | 0.0 | \$271.20 | \$1,236.00 | \$0.00 | \$0.00 | \$0.00 | \$1,507.20 | 21.6% |
| Locations: | 4 | 149.0 | 0.0 | \$2,030,14 | \$4.961.00 | \$0.00 | \$0.00 | \$0.00 | \$6.991.14 | |

| WORK SUMMARY BY LOCATION | |
|--------------------------|--|
| MONTH OF November 2016 | |
| SIGN INSTALLATIONS | |
| | |
| | |
| | |

Cost Summary By Location

Report Dates 11/01/2016 11/29/2016
Location All Locations
Location Type All Location Types
District All Location Districts
Surface All Surface Types
Pavement All Pavement Types

Task Type All Funds
Employee All Employees
Contractor All Contractors
Fund All Funds

| | Labor Ho | urs | | | | | | | |
|-------------------------|----------|-----|------------|----------|----------|----------|----------|-------------------|------|
| Location | Regular | OT | Labor Cost | Eqp Cost | Mat Cost | Con Cost | Overhead | Total Cost | % |
| Branson Ln | 2.0 | 0.0 | \$26.78 | \$71.76 | \$48.33 | \$0.00 | \$0.00 | \$146.87 | 3.7% |
| Browning Dr. | 2.0 | 0.0 | \$25.60 | \$71.76 | \$59.38 | \$0.00 | \$0.00 | \$156.74 | 4.0% |
| Burrell Rd | 2.0 | 0.0 | \$20.60 | \$71.76 | \$29.69 | \$0.00 | \$0.00 | \$122.05 | 3.1% |
| Cain Rd | 2.0 | 0.0 | \$20.60 | \$71.76 | \$29.69 | \$0.00 | \$0.00 | \$122.05 | 3.1% |
| Catlett Rd | 3.0 | 0.0 | \$38.40 | \$107.64 | \$37.28 | \$0.00 | \$0.00 | \$183.32 | 4.7% |
| Chapel Hill Rd | 2.0 | 0.0 | \$26.78 | \$71.76 | \$48.33 | \$0.00 | \$0.00 | \$146.87 | 3.7% |
| Church Rd | 2.0 | 0.0 | \$20.60 | \$71.76 | \$20.98 | \$0.00 | \$0.00 | \$113.34 | 2.9% |
| Fulton Street | 2.0 | 0.0 | \$25.60 | \$71.76 | \$51.50 | \$0.00 | \$0.00 | \$148.86 | 3.8% |
| Germantown Rd | 5.0 | 0.0 | \$54.59 | \$179.40 | \$81.58 | \$0.00 | \$0.00 | \$315.57 | 8.0% |
| Hart Rd | 2.0 | 0.0 | \$20.60 | \$71.76 | \$149.12 | \$0.00 | \$0.00 | \$241.48 | 6.1% |
| Kemper Creek | 3.0 | 0.0 | \$30.90 | \$107.64 | \$29.69 | \$0.00 | \$0.00 | \$168.23 | 4.3% |
| Livingston Vernon Rd | 1.0 | 0.0 | \$10.30 | \$35.88 | \$30.94 | \$0.00 | \$0.00 | \$77.12 | 2.0% |
| Mcdonald Rd | 2.0 | 0.0 | \$20.60 | \$71.76 | \$18.64 | \$0.00 | \$0.00 | \$111.00 | 2.8% |
| Old 51 Rd | 2.0 | 0.0 | \$20.60 | \$71.76 | \$37.28 | \$0.00 | \$0.00 | \$129.64 | 3.3% |
| Old Hwy 51 | 3.0 | 0.0 | \$30.90 | \$107.64 | \$100.30 | \$0.00 | \$0.00 | \$238.84 | 6.1% |
| Ramage Rd | 2.0 | 0.0 | \$26.78 | \$71.76 | \$20.98 | \$0.00 | \$0.00 | \$119.52 | 3.0% |
| Riley Williams Rd | 2.0 | 0.0 | \$26.78 | \$71.76 | \$37.28 | \$0.00 | \$0.00 | \$135.82 | 3.4% |
| Robinson Springs Rd Ext | 2.0 | 0.0 | \$26.78 | \$71.76 | \$32.64 | \$0.00 | \$0.00 | \$131.18 | 3.3% |
| Shady Grove Rd | 1.0 | 0.0 | \$10.30 | \$35.88 | \$12.40 | \$0.00 | \$0.00 | \$58.58 | 1.5% |
| Stokes Rd | 2.0 | 0.0 | \$26.78 | \$71.76 | \$20.98 | \$0.00 | \$0.00 | \$119.52 | 3.0% |
| Stribling Rd | 3.0 | 0.0 | \$35.90 | \$107.64 | \$34.98 | \$0.00 | \$0.00 | \$178.52 | 4.5% |
| Striblng Road Extension | 1.0 | 0.0 | \$13.39 | \$35.88 | \$12.40 | \$0.00 | \$0.00 | \$61.67 | 1.6% |
| Stump Bridge Rd | 2.0 | 0.0 | \$25.60 | \$71.76 | \$68.32 | \$0.00 | \$0.00 | \$165.68 | 4.2% |
| Virlilia Rd | 2.0 | 0.0 | \$25.60 | \$71.76 | \$130.48 | \$0.00 | \$0.00 | \$227.84 | 5.8% |
| Way Cir | 3.0 | 0.0 | \$30.90 | \$107.64 | \$48.33 | \$0.00 | \$0.00 | \$186.87 | 4.7% |
| Winchester Dr. PVT | 2.0 | 0.0 | \$25.60 | \$71.76 | \$37.28 | \$0.00 | \$0.00 | \$134.64 | 3.4% |

\$2,045.16

\$1,228.80

\$0.00

\$0.00

\$3,941.82

\$667.86

Locations:

26

57.0

0.0

Cost Summary By Location

Report Dates 11/01/2016 11/29/2016
Location All Locations
Location Type All Location Types
District All Location Districts
Surface All Surface Types
Pavement All Pavement Types

| Labor Hou | rs |
|-----------|----|
| D | ~ |

| Location | | Regular | OT | Labor Cost | Eqp Cost | Mat Cost | Con Cost | Overhead | Total Cost | % |
|---------------------|----|---------|-----|------------|------------|----------|----------|----------|------------|-------|
| Abernathy Rd | | 1.0 | 0.0 | \$10.30 | \$35.88 | \$0.00 | \$0.00 | \$0.00 | \$46.18 | 1.2% |
| Casmir Dr | | 2.0 | 0.0 | \$26.19 | \$71.76 | \$0.00 | \$0.00 | \$0.00 | \$97.95 | 2.5% |
| Castens Dr | | 4.0 | 0.0 | \$52.38 | \$143.52 | \$0.00 | \$0.00 | \$0.00 | \$195.90 | 5.1% |
| Catlett Rd | | 3.0 | 0.0 | \$40.17 | \$107.64 | \$0.00 | \$0.00 | \$0.00 | \$147.81 | 3.8% |
| Cox Ferry Rd | | 4.0 | 0.0 | \$43.26 | \$143.52 | \$0.00 | \$0.00 | \$0.00 | \$186.78 | 4.9% |
| Dampeer Rd | | 2.0 | 0.0 | \$26.19 | \$71.76 | \$0.00 | \$0.00 | \$0.00 | \$97.95 | 2.5% |
| Endris Rd | | 2.0 | 0.0 | \$26.19 | \$71.76 | \$0.00 | \$0.00 | \$0.00 | \$97.95 | 2.5% |
| Gee Rd | | 4.0 | 0.0 | \$43.26 | \$143.52 | \$0.00 | \$0.00 | \$0.00 | \$186.78 | 4.9% |
| Gluckstadt Rd | | 3.0 | 0.0 | \$40.17 | \$107.64 | \$0.00 | \$0.00 | \$0.00 | \$147.81 | 3.8% |
| Greens Crossing Rd | | 0.5 | 0.0 | \$6.55 | \$17.94 | \$0.00 | \$0.00 | \$0.00 | \$24.49 | 0.6% |
| Harris Rd | | 2.0 | 0.0 | \$21.63 | \$71.76 | \$0.00 | \$0.00 | \$0.00 | \$93.39 | 2.4% |
| Kearney Rd | | 2.0 | 0.0 | \$26.19 | \$71.76 | \$0.00 | \$0.00 | \$0.00 | \$97.95 | 2.5% |
| Kirkwood Dr | | 2.0 | 0.0 | \$26.19 | \$71.76 | \$0.00 | \$0.00 | \$0.00 | \$97.95 | 2.5% |
| Lake Cavalier Rd | | 0.5 | 0.0 | \$6.55 | \$17.94 | \$0.00 | \$0.00 | \$0.00 | \$24.49 | 0.6% |
| Ledora Ln | | 2.0 | 0.0 | \$26.19 | \$71.76 | \$0.00 | \$0.00 | \$0.00 | \$97.95 | 2.5% |
| Loring Rd | | 4.0 | 0.0 | \$43.26 | \$143.52 | \$0.00 | \$0.00 | \$0.00 | \$186.78 | 4.9% |
| Mccullough Rd | | 4.0 | 0.0 | \$43.26 | \$143.52 | \$0.00 | \$0.00 | \$0.00 | \$186.78 | 4.9% |
| Moss Rd | | 2.0 | 0.0 | \$26.19 | \$71.76 | \$0.00 | \$0.00 | \$0.00 | \$97.95 | 2.5% |
| North Old Canton Rd | l | 8.0 | 0.0 | \$107.12 | \$287.04 | \$0.00 | \$0.00 | \$0.00 | \$394.16 | 10.2% |
| Old 51 Rd | | 4.0 | 0.0 | \$43.26 | \$143.52 | \$0.00 | \$0.00 | \$0.00 | \$186.78 | 4.9% |
| Old Natchez Trace | | 2.0 | 0.0 | \$26.19 | \$71.76 | \$0.00 | \$0.00 | \$0.00 | \$97.95 | 2.5% |
| Pine Grove Rd | | 2.0 | 0.0 | \$26.19 | \$71.76 | \$0.00 | \$0.00 | \$0.00 | \$97.95 | 2.5% |
| Pisgah Bottom Rd | | 2.0 | 0.0 | \$26.19 | \$71.76 | \$0.00 | \$0.00 | \$0.00 | \$97.95 | 2.5% |
| Powell Rd | | 2.0 | 0.0 | \$26.19 | \$71.76 | \$0.00 | \$0.00 | \$0.00 | \$97.95 | 2.5% |
| Rankin Rd | | 2.0 | 0.0 | \$26.19 | \$71.76 | \$0.00 | \$0.00 | \$0.00 | \$97.95 | 2.5% |
| Renfroe Dr | | 5.0 | 0.0 | \$54.59 | \$179.40 | \$0.00 | \$0.00 | \$0.00 | \$233.99 | 6.1% |
| Rouser Rd | | 2.0 | 0.0 | \$26.19 | \$71.76 | \$0.00 | \$0.00 | \$0.00 | \$97.95 | 2.5% |
| Samuels Ln | | 0.5 | 0.0 | \$6.55 | \$17.94 | \$0.00 | \$0.00 | \$0.00 | \$24.49 | 0.6% |
| Sharon Rd | | 2.0 | 0.0 | \$26.19 | \$71.76 | \$0.00 | \$0.00 | \$0.00 | \$97.95 | 2.5% |
| Society Ridge Rd | | 0.5 | 0.0 | \$6.55 | \$17.94 | \$0.00 | \$0.00 | \$0.00 | \$24.49 | 0.6% |
| Terri Rd | | 2.0 | 0.0 | \$21.63 | \$71.76 | \$0.00 | \$0.00 | \$0.00 | \$93.39 | 2.4% |
| Virginia Ave | | 2.0 | 0.0 | \$21.63 | \$71.76 | \$0.00 | \$0.00 | \$0.00 | \$93.39 | 2.4% |
| Locations: | 32 | 80.0 | 0.0 | \$978.77 | \$2,870.40 | \$0.00 | \$0.00 | \$0.00 | \$3,849.17 | |

| WORK SUMMARY BY LOCATION | |
|--------------------------|--|
| MONTH OF November 2016 | |
| CULVERT INSTALLATIONS | |
| | |
| | |
| | |

Cost Summary By Location

Report Dates 11/01/2016 11/29/2016
Location All Locations
Location Type All Location Types
District All Location Districts
Surface All Surface Types
Pavement All Pavement Types

Task Culvert Installation
Task Type All Funds
Employee All Employees
Contractor All Contractors
Fund All Funds

| • | | Labor Ho | urs | | | | | | | |
|----------------|---|----------|-----|------------|----------|------------|----------|----------|-------------------|-------|
| Location | | Regular | OT | Labor Cost | Eqp Cost | Mat Cost | Con Cost | Overhead | Total Cost | % |
| Gunston Ct | | 2.0 | 0.0 | \$30.90 | \$70.00 | \$251.80 | \$0.00 | \$0.00 | \$352.70 | 8.8% |
| John Day Rd | | 4.0 | 0.0 | \$86.16 | \$140.00 | \$377.70 | \$0.00 | \$0.00 | \$603.86 | 15.1% |
| Lottville Rd | | 4.0 | 0.0 | \$86.16 | \$140.00 | \$377.70 | \$0.00 | \$0.00 | \$603.86 | 15.1% |
| Sharon Rd | | 3.0 | 0.0 | \$46.35 | \$105.00 | \$377.70 | \$0.00 | \$0.00 | \$529.05 | 13.2% |
| Twelve Oaks Rd | | 3.0 | 0.0 | \$46.35 | \$105.00 | \$377.70 | \$0.00 | \$0.00 | \$529.05 | 13.2% |
| Village Cir | | 9.0 | 0.0 | \$193.86 | \$225.00 | \$503.60 | \$0.00 | \$0.00 | \$922.46 | 23.1% |
| Virgin Mary Rd | | 4.0 | 0.0 | \$61.80 | \$140.00 | \$251.80 | \$0.00 | \$0.00 | \$453.60 | 11.4% |
| Locations: | 7 | 29.0 | 0.0 | \$551.58 | \$925.00 | \$2,518.00 | \$0.00 | \$0.00 | \$3,994.58 | |

Cost Summary By Location

Report Dates 11/01/2016 11/29/2016
Location All Locations
Location Type All Location Types
District All Location Districts
Surface All Surface Types
Pavement All Pavement Types

Task Clean out Culvert
Task Type All Funds
Employee All Employees
Contractor All Contractors
Fund All Funds

| | | Labor Ho | urs | | | | | | | |
|---------------|---|----------|-----|------------|------------|----------|----------|----------|----------------|--------------|
| Location | | Regular | OT | Labor Cost | Eqp Cost | Mat Cost | Con Cost | Overhead | Total Cost % | % |
| Cain Rd | · | 16.0 | 0.0 | \$227.04 | \$400.00 | \$0.00 | \$0.00 | \$0.00 | \$627.04 33.69 | % |
| Free Union Rd | | 12.0 | 0.0 | \$185.52 | \$520.00 | \$0.00 | \$0.00 | \$0.00 | \$705.52 37.89 | % |
| Mt Zion Rd | | 8.0 | 0.0 | \$113.52 | \$420.00 | \$0.00 | \$0.00 | \$0.00 | \$533.52 28.6% | % |
| Locations: | 3 | 36.0 | 0.0 | \$526.08 | \$1,340.00 | \$0.00 | \$0.00 | \$0.00 | \$1,866.08 | _ |

Cost Summary By Location


Report Dates 11/01/2016 11/29/2016
Location All Locations
Location Type All Location Types
District All Location Districts
Surface All Surface Types
Pavement All Pavement Types

| Location | | Regular | OT | Labor Cost | Eqp Cost | Mat Cost | Con Cost | Overhead | Total Cost % |
|----------------|---|---------|-----|------------|----------|----------|----------|----------|-----------------|
| Old Orchard Rd | | 8.0 | 0.0 | \$172.32 | \$280.00 | \$22.10 | \$0.00 | \$0.00 | \$474.42 100.0% |
| Locations: | 1 | 8.0 | 0.0 | \$172.32 | \$280.00 | \$22.10 | \$0.00 | \$0.00 | \$474.42 |

Cost Summary By Location

Report Dates 11/01/2016 11/29/2016
Location All Locations
Location Type All Location Types
District All Location Districts
Surface All Surface Types
Pavement All Pavement Types

| Location | | Regular | OT | Labor Cost | Eqp Cost | Mat Cost | Con Cost | Overhead | Total Cost % |
|------------------|------|---------|-----|------------|----------|----------|----------|----------|-----------------|
| Blackberry Creel | c Rd | 24.0 | 0.0 | \$334.80 | \$0.00 | \$0.00 | \$0.00 | \$0.00 | \$334.80 100.0% |
| Locations: | 1 | 24.0 | 0.0 | \$334.80 | \$0.00 | \$0.00 | \$0.00 | \$0.00 | \$334.80 |



Cost Summary By Location

Report Dates 11/01/2016 11/29/2016 Location All Locations Location Type All Location Types District All Location Districts Surface All Surface Types Pavement All Pavement Types

| Labor Hours |
|-------------|
| |

| | Labor Ho | | | | | | | | |
|----------------------|----------|-----|------------|------------|----------|----------|----------|------------|-------|
| Location | Regular | OT | Labor Cost | Eqp Cost | Mat Cost | Con Cost | Overhead | Total Cost | % |
| Beaverdam Rd | 6.0 | 0.0 | \$68.09 | \$240.00 | \$0.00 . | \$0.00 | \$0.00 | \$308.09 | 2.0% |
| Ben Luckett Rd | 1.5 | 0.0 | \$17.00 | \$60.00 | \$0.00 | \$0.00 | \$0.00 | \$77.00 | 0.5% |
| Camden Rd | 12.0 | 0.0 | \$136.17 | \$480.00 | \$0.00 | \$0.00 | \$0.00 | \$616.17 | 4.0% |
| Church St | 1.0 | 0.0 | \$10.00 | \$40.00 | \$0.00 | \$0.00 | \$0.00 | \$50.00 | 0.3% |
| Clarkdell Rd | 7.5 | 0.0 | \$83.33 | \$300.00 | \$0.00 | \$0.00 | \$0.00 | \$383.33 | 2.5% |
| Davis Crossing Rd | 6.0 | 0.0 | \$64.00 | \$240.00 | \$0.00 | \$0.00 | \$0.00 | \$304.00 | 2.0% |
| Dowdle St | 1.0 | 0.0 | \$10.00 | \$40.00 | \$0.00 | \$0.00 | \$0.00 | \$50.00 | 0.3% |
| Doyle Rd | 0.5 | 0.0 | \$6.70 | \$20.00 | \$0.00 | \$0.00 | \$0.00 | \$26.70 | 0.2% |
| Dry Creek Rd | 16.0 | 0.0 | \$199.80 | \$623.52 | \$0.00 | \$0.00 | \$0.00 | \$823.32 | 5.3% |
| East Sowell Rd | 7.5 | 0.0 | \$83.00 | \$300.00 | \$0.00 | \$0.00 | \$0.00 | \$383.00 | 2.5% |
| Finney Rd | 7.5 | 0.0 | \$80.00 | \$300.00 | \$0.00 | \$0.00 | \$0.00 | \$380.00 | 2.4% |
| Goodloe Rd | 16.5 | 0.0 | \$176.00 | \$660.00 | \$0.00 | \$0.00 | \$0.00 | \$836.00 | 5.4% |
| Hargon Rd | 1.0 | 0.0 | \$11.00 | \$40.00 | \$0.00 | \$0.00 | \$0.00 | \$51.00 | 0.3% |
| Holiday Rd | 0.5 | 0.0 | \$5.50 | \$20.00 | \$0.00 | \$0.00 | \$0.00 | \$25.50 | 0.2% |
| Livingston Church Rd | 3.0 | 0.0 | \$40.17 | \$120.00 | \$0.00 | \$0.00 | \$0.00 | \$160.17 | 1.0% |
| Loring Rd | 38.0 | 0.0 | \$431.21 | \$1,520.00 | \$0.00 | \$0.00 | \$0.00 | \$1,951.21 | 12.6% |
| Lynn Rd | 0.5 | 0.0 | \$5.50 | \$20.00 | \$0.00 | \$0.00 | \$0.00 | \$25.50 | 0.2% |
| Mcdougal Rd | 0.5 | 0.0 | \$5.67 | \$20.00 | \$0.00 | \$0.00 | \$0.00 | \$25.67 | 0.2% |
| Morgan Rd | 4.5 | 0.0 | \$48.00 | \$180.00 | \$0.00 | \$0.00 | \$0.00 | \$228.00 | 1.5% |
| Mt Pilgrim Rd | 19.5 | 0.0 | \$216.65 | \$780.00 | \$0.00 | \$0.00 | \$0.00 | \$996.65 | 6.4% |
| North Old Canton Rd | 26.0 | 0.0 | \$299.93 | \$1,040.00 | \$0.00 | \$0.00 | \$0.00 | \$1,339.93 | 8.6% |
| Pisgah Bottom Rd | 8.5 | 0.0 | \$156.60 | \$307.04 | \$0.00 | \$0.00 | \$0.00 | \$463.64 | 3.0% |
| Quail Hollow | 0.5 | 0.0 | \$5.67 | \$20.00 | \$0.00 | \$0.00 | \$0.00 | \$25.67 | 0.2% |
| Reid Rd E | 0.5 | 0.0 | \$6.70 | \$20.00 | \$0.00 | \$0.00 | \$0.00 | \$26.70 | 0.2% |
| Riley Williams Rd | 4.0 | 0.0 | \$49.95 | \$155.88 | \$0.00 | \$0.00 | \$0.00 | \$205.83 | 1.3% |
| Rocky Hill Rd | 31.0 | 0.0 | \$414.33 | \$1,207.04 | \$0.00 | \$0.00 | \$0.00 | \$1,621.37 | 10.4% |
| Sharon Rd | 8.0 | 0.0 | \$99.90 | \$311.76 | \$0.00 | \$0.00 | \$0.00 | \$411.66 | 2.7% |
| Shooting Range | 10.5 | 0.0 | \$116.66 | \$420.00 | \$0.00 | \$0.00 | \$0.00 | \$536.66 | 3.5% |
| Shrock Rd | 7.0 | 0.0 | \$81.17 | \$280.00 | \$0.00 | \$0.00 | \$0.00 | \$361.17 | 2.3% |
| Sims Rd | 4.0 | 0.0 | \$49.95 | \$155.88 | \$0.00 | \$0.00 | \$0.00 | \$205.83 | 1.3% |
| Smith Carr Rd | 3.0 | 0.0 | \$33.33 | \$120.00 | \$0.00 | \$0.00 | \$0.00 | \$153.33 | 1.0% |
| Strong Rd | 0.5 | 0.0 | \$5.67 | \$20.00 | \$0.00 | \$0.00 | \$0.00 | \$25.67 | 0.2% |
| Stump Bridge Rd | 29.0 | 0.0 | \$314.78 | \$1,160.00 | \$0.00 | \$0.00 | \$0.00 | \$1,474.78 | 9.5% |
| Sutherland Rd | 8.0 | 0.0 | \$90.78 | \$320.00 | \$0.00 | \$0.00 | \$0.00 | \$410.78 | 2.6% |
| Tithelo Rd | 8.0 | 0.0 | \$90.78 | \$320.00 | \$0.00 | \$0.00 | \$0.00 | \$410.78 | 2.6% |
| Tucker Rd | 1.5 | 0.0 | \$16.50 | \$60.00 | \$0.00 | \$0.00 | \$0.00 | \$76.50 | 0.5% |
| Victoria Ln | 1.0 | 0.0 | \$13.39 | \$40.00 | \$0.00 | \$0.00 | \$0.00 | \$53.39 | 0.3% |

Cost Summary By Location

Report Dates 11/01/2016 11/29/2016
Location All Locations
Location Type All Location Types
District All Location Districts
Surface All Surface Types
Pavement All Pavement Types

| Location | | Regular | OT | Labor Cost | Eqp Cost | Mat Cost | Con Cost | Overhead | Total Cost | % |
|---------------|----|---------|-----|------------|-------------|----------|----------|----------|-------------|------|
| Williamson Rd | | 0.5 | 0.0 | \$5.50 | \$20.00 | \$0.00 | \$0.00 | \$0.00 | \$25.50 | 0.2% |
| Locations: | 38 | 302.0 | 0.0 | \$3,549.32 | \$11,981.12 | \$0.00 | \$0.00 | \$0.00 | \$15,530.44 | |

Cost Summary By Location

Report Dates 11/01/2016 11/29/2016

Location All Locations

Location Type All Location Types

District All Location Districts

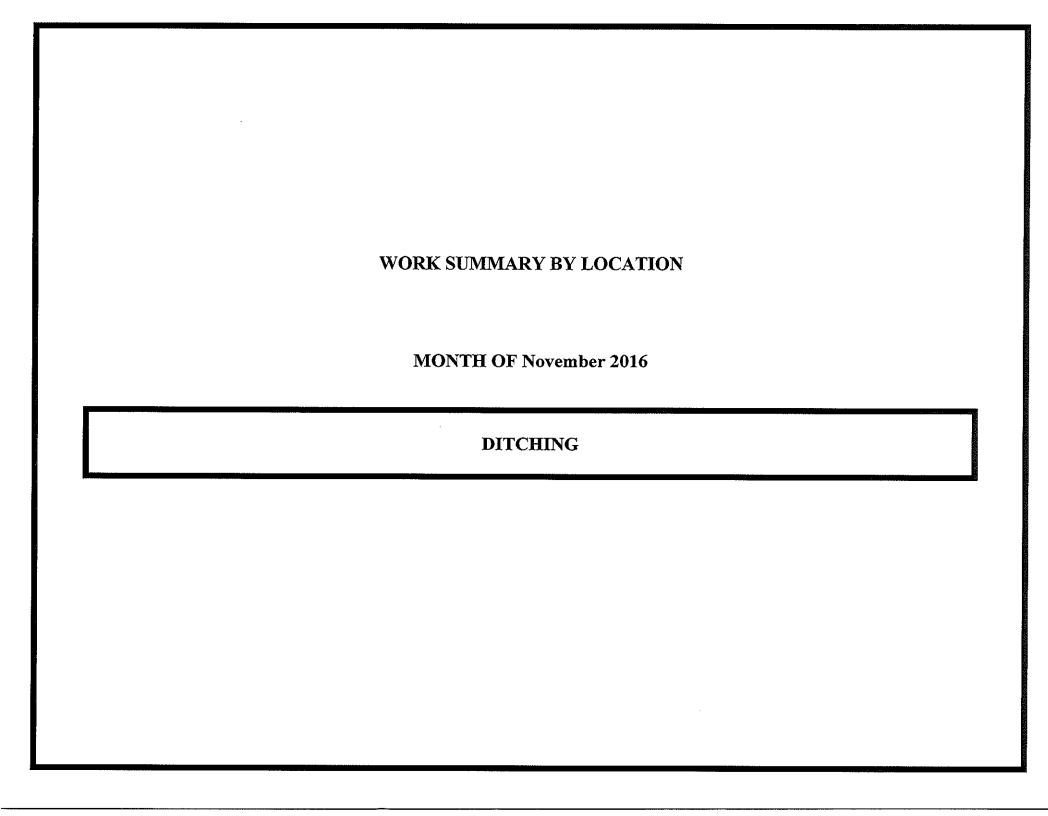
Surface All Surface Types

Pavement All Pavement Types

Task Mowing & Limb Cutting
Task Type All Funds
Employee All Employees
Contractor All Contractors

Fund All Funds

| | | Labor Ho | urs | | | | | | | |
|--------------------|---|----------|-----|------------|------------|----------|----------|----------|------------|-------|
| Location | | Regular | OT | Labor Cost | Eqp Cost | Mat Cost | Con Cost | Overhead | Total Cost | % |
| Endris Rd | | 2.0 | 0.0 | \$26.78 | \$71.76 | \$0.00 | \$0.00 | \$0.00 | \$98.54 | 3.2% |
| Finney Rd | | 15.0 | 0.0 | \$166.95 | \$579.40 | \$0.00 | \$0.00 | \$0.00 | \$746.35 | 24.3% |
| Goodloe Rd | | 6.0 | 0.0 | \$70.17 | \$227.64 | \$0.00 | \$0.00 | \$0.00 | \$297.81 | 9.7% |
| Mt Pilgrim Rd | | 21.0 | 0.0 | \$226.95 | \$840.00 | \$0.00 | \$0.00 | \$0.00 | \$1,066.95 | 34.8% |
| North Old Canton R | d | 17.0 | 0.0 | \$190.34 | \$667.64 | \$0.00 | \$0.00 | \$0.00 | \$857.98 | 28.0% |
| Locations: | 5 | 61.0 | 0.0 | \$681.19 | \$2,386,44 | \$0.00 | \$0.00 | \$0.00 | \$3.067.63 | |



Cost Summary By Location

Report Dates 11/01/2016 11/29/2016
Location All Locations
Location Type All Location Types
District All Location Districts
Surface All Surface Types
Pavement All Pavement Types

| | | Labor Ho | urs | | | | | | |
|----------------|---|----------|-----|------------|------------|----------|----------|----------|----------------|
| Location | | Regular | OT | Labor Cost | Eqp Cost | Mat Cost | Con Cost | Overhead | Total Cost % |
| Cain Rd | | 8.0 | 0.0 | \$108.00 | \$200.00 | \$0.00 | \$0.00 | \$0.00 | \$308.00 12.1% |
| Germantown Ln | | 8.0 | 0.0 | \$172.32 | \$280.00 | \$0.00 | \$0.00 | \$0.00 | \$452.32 17.8% |
| Mullinville Rd | | 8.0 | 0.0 | \$119.04 | \$600.00 | \$0.00 | \$0.00 | \$0.00 | \$719.04 28.3% |
| Munich Dr | | 16.0 | 0.0 | \$295.92 | \$560.00 | \$0.00 | \$0.00 | \$0.00 | \$855.92 33.7% |
| Permenter Rd | | 4.0 | 0.0 | \$61.80 | \$140.00 | \$0.00 | \$0.00 | \$0.00 | \$201.80 8.0% |
| Locations: | 5 | 44.0 | 0.0 | \$757.08 | \$1,780.00 | \$0.00 | \$0.00 | \$0.00 | \$2,537.08 |

Cost Summary By Location

Report Dates 11/01/2016 11/29/2016
Location All Locations
Location Type All Location Types
District All Location Districts
Surface All Surface Types
Pavement All Pavement Types

Task Driving Truck
Task Type All Funds
Employee All Employees
Contractor All Contractors
Fund All Funds

| | Labor Ho | ours | | | | | | | |
|--|----------|------|------------|-------------|----------|----------|----------|-------------------|-------|
| Location | Regular | OT | Labor Cost | Eqp Cost | Mat Cost | Con Cost | Overhead | Total Cost | % |
| Academy St | 4.0 | 0.0 | \$50.00 | \$300.00 | \$0.00 | \$0.00 | \$0.00 | \$350.00 | 0.4% |
| Ben Luckett Rd | 8.0 | 0.0 | \$151.60 | \$287.04 | \$0.00 | \$0.00 | \$0.00 | \$438.64 | 0.5% |
| Blackberry Creek Rd | 64.0 | 0.0 | \$798.72 | \$3,943.04 | \$0.00 | \$0.00 | \$0.00 | \$4,741.76 | 5.5% |
| Blackberry Ln | 8.0 | 0.0 | \$100.00 | \$600.00 | \$0.00 | \$0.00 | \$0.00 | \$700.00 | 0.8% |
| Calhoun Pkwy | 30.0 | 0.0 | \$383.08 | \$1,841.50 | \$0.00 | \$0.00 | \$0.00 | \$2,224.58 | 2.6% |
| Church Rd | 8.0 | 0.0 | \$103.42 | \$464.00 | \$0.00 | \$0.00 | \$0.00 | \$567.42 | 0.7% |
| Dobson Ave | 32.0 | 0.0 | \$411.84 | \$2,400.00 | \$0.00 | \$0.00 | \$0.00 | \$2,811.84 | 3.3% |
| Firetower Rd | 4.0 | 0.0 | \$50.00 | \$300.00 | \$0.00 | \$0.00 | \$0.00 | \$350.00 | 0.4% |
| Fulton Street | 4.0 | 0.0 | \$50.00 | \$300.00 | \$0.00 | \$0.00 | \$0.00 | \$350.00 | 0.4% |
| Germantown Ln | 8.0 | 0.0 | \$122.40 | \$618.00 | \$0.00 | \$0.00 | \$0.00 | \$740.40 | 0.9% |
| Gluckstadt Rd | 216.0 | 0.0 | \$2,807.08 | \$15,964.00 | \$0.00 | \$0.00 | \$0.00 | \$18,771.08 | 21.9% |
| Goodloe Rd | 16.0 | 0.0 | \$211.80 | \$1,040.00 | \$0.00 | \$0.00 | \$0.00 | \$1,251.80 | 1.5% |
| Gunston Ct | 4.0 | 0.0 | \$50.00 | \$300.00 | \$0.00 | \$0.00 | \$0.00 | \$350.00 | 0.4% |
| Hargon Rd | 8.0 | 0.0 | \$151.60 | \$287.04 | \$0.00 | \$0.00 | \$0.00 | \$438.64 | 0.5% |
| John Day Rd | 8.0 | 0.0 | \$133.20 | \$609.00 | \$0.00 | \$0.00 | \$0.00 | \$742.20 | 0.9% |
| Lottville Rd | 8.0 | 0.0 | \$133.20 | \$609.00 | \$0.00 | \$0.00 | \$0.00 | \$742.20 | 0.9% |
| Madison County Parking Lot(Fast Pack Bld | 160.0 | 0.0 | \$2,017.60 | \$10,588.00 | \$0.00 | \$0.00 | \$0.00 | \$12,605.60 | 14.7% |
| Munich Dr | 24.0 | 0.0 | \$300.00 | \$1,800.00 | \$0.00 | \$0.00 | \$0.00 | \$2,100.00 | 2.5% |
| Muscadine Path | 15.0 | 0.0 | \$192.35 | \$785.00 | \$0.00 | \$0.00 | \$0.00 | \$977.35 | 1.1% |
| New Castle Rd | 8.0 | 0.0 | \$122.40 | \$618.00 | \$103.06 | \$0.00 | \$0.00 | \$843.46 | 1.0% |
| North West St | 4.0 | 0.0 | \$50.00 | \$300.00 | \$0.00 | \$0.00 | \$0.00 | \$350.00 | 0.4% |
| Old Orchard Rd | 16.0 | 0.0 | \$238.80 | \$1,218.00 | \$0.00 | \$0.00 | \$0.00 | \$1,456.80 | 1.7% |
| Permenter Rd | 4.0 | 0.0 | \$50.00 | \$300.00 | \$0.00 | \$0.00 | \$0.00 | \$350.00 | 0.4% |
| Sharon Rd | 6.0 | 0.0 | \$75.00 | \$450.00 | \$0.00 | \$0.00 | \$0.00 | \$525.00 | 0.6% |
| South Union Street | 4.0 | 0.0 | \$50.00 | \$300.00 | \$0.00 | \$0.00 | \$0.00 | \$350.00 | 0.4% |
| Stout Rd | 20.0 | 0.0 | \$253.88 | \$1,228.00 | \$0.00 | \$0.00 | \$0.00 | \$1,481.88 | 1.7% |
| Stribling Rd | 4.0 | 0.0 | \$67.12 | \$309.00 | \$0.00 | \$0.00 | \$0.00 | \$376.12 | 0.4% |
| Twelve Oaks Rd | 6.0 | 0.0 | \$75.00 | \$450.00 | \$0.00 | \$0.00 | \$0.00 | \$525.00 | 0.6% |
| Virgin Mary Rd | 4.0 | 0.0 | \$50.00 | \$300.00 | \$0.00 | \$0.00 | \$0.00 | \$350.00 | 0.4% |
| Yard | 302.0 | 0.0 | \$3,843.64 | \$22,890.54 | \$968.72 | \$0.00 | \$0.00 | \$27,702.90 | 32.4% |

\$71,399.16

\$1,071.78

\$0.00

\$0.00

Locations:

30

1,007.0

0.0

\$13,093.73

\$85,564.67

Cost Summary By Location

13

236.0

0.0

\$4,031.52

Report Dates 11/01/2016 11/29/2016
Location All Locations
Location Type All Location Types
District All Location Districts
Surface All Surface Types
Pavement All Pavement Types

Task Type All Funds
Employee All Employees
Contractor All Contractors
Fund All Funds

\$0.00

\$13,875.52

| | Labor Ho | urs | | | | | | | |
|--|----------|-----|------------|------------|----------|----------|----------|------------|-------|
| Location | Regular | OT | Labor Cost | Eqp Cost | Mat Cost | Con Cost | Overhead | Total Cost | % |
| Blackberry Creek Rd | 24.0 | 0.0 | \$396.40 | \$1,560.00 | \$0.00 | \$0.00 | \$0.00 | \$1,956.40 | 14.1% |
| Calhoun Pkwy | 8.0 | 0.0 | \$101.84 | \$200.00 | \$0.00 | \$0.00 | \$0.00 | \$301.84 | 2.2% |
| Dobson Ave | 8.0 | 0.0 | \$101.84 | \$56.00 | \$0.00 | \$0.00 | \$0.00 | \$157.84 | 1.1% |
| Gluckstadt Rd | 8.0 | 0.0 | \$111.28 | \$600.00 | \$0.00 | \$0.00 | \$0.00 | \$711.28 | 5.1% |
| Goodloe Rd | 4.0 | 0.0 | \$86.16 | \$140.00 | \$0.00 | \$0.00 | \$0.00 | \$226.16 | 1.6% |
| Madison County Parking Lot(Fast Pack Bld | 128.0 | 0.0 | \$2,457.92 | \$5,456.00 | \$0.00 | \$0.00 | \$0.00 | \$7,913.92 | 57.0% |
| Mt Zion Rd | 4.0 | 0.0 | \$72.00 | \$100.00 | \$0.00 | \$0.00 | \$0.00 | \$172.00 | 1.2% |
| Mullinville Rd | 8.0 | 0.0 | \$108.00 | \$640.00 | \$0.00 | \$0.00 | \$0.00 | \$748.00 | 5.4% |
| Rocky Hill Rd | 4.0 | 0.0 | \$72.00 | \$100.00 | \$0.00 | \$0.00 | \$0.00 | \$172.00 | 1.2% |
| South Deerfield Dr | 4.0 | 0.0 | \$47.40 | \$80.00 | \$0.00 | \$0.00 | \$0.00 | \$127.40 | 0.9% |
| Stout Rd | 24.0 | 0.0 | \$318.00 | \$312.00 | \$0.00 | \$0.00 | \$0.00 | \$630.00 | 4.5% |
| Village Cir | 4.0 | 0.0 | \$47.40 | \$80.00 | \$0.00 | \$0.00 | \$0.00 | \$127.40 | 0.9% |
| Yard | 8.0 | 0.0 | \$111.28 | \$520.00 | \$0.00 | \$0.00 | \$0.00 | \$631.28 | 4.5% |

\$9,844.00

\$0.00

\$0.00

Locations:

Cost Summary By Location

Report Dates 11/01/2016 11/29/2016
Location All Locations
Location Type All Location Types
District All Location Districts
Surface All Surface Types
Pavement All Pavement Types

Task General Labor
Task Type All Funds
Employee All Employees
Contractor All Contractors
Fund All Funds

| Location Regular OT Labor Cost Eqp Cost Mat Cost Con Cost Overhead Total Cost Abernathy Rd 9.0 0.0 \$113.17 \$235.88 \$0.00 \$0.00 \$0.00 \$349.05 Allard Rd 4.0 0.0 \$43.26 \$143.52 \$0.00 \$0.00 \$0.00 \$186.78 Ben Luckett Rd 8.0 0.0 \$86.52 \$287.04 \$0.00 \$0.00 \$0.00 \$373.56 Bill Presley Rd 4.0 0.0 \$43.26 \$143.52 \$0.00 \$0.00 \$0.00 \$186.78 | % 1.0% 0.5% 1.1% 0.5% 3.6% 0.5% 0.3% |
|--|---|
| Allard Rd 4.0 0.0 \$43.26 \$143.52 \$0.00 \$0.00 \$0.00 \$186.78 Ben Luckett Rd 8.0 0.0 \$86.52 \$287.04 \$0.00 \$0.00 \$0.00 \$373.56 Bill Presley Rd 4.0 0.0 \$43.26 \$143.52 \$0.00 \$0.00 \$0.00 \$186.78 | 0.5% 1.1% 0.5% 3.6% 0.5% 0.3% |
| Ben Luckett Rd 8.0 0.0 \$86.52 \$287.04 \$0.00 \$0.00 \$0.00 \$373.56 Bill Presley Rd 4.0 0.0 \$43.26 \$143.52 \$0.00 \$0.00 \$0.00 \$186.78 | 1.1% 0.5% 3.6% 0.5% 0.3% |
| Bill Presley Rd 4.0 0.0 \$43.26 \$143.52 \$0.00 \$0.00 \$0.00 \$186.78 | 0.5% 3.6% 0.5% 0.3% |
| | 3.6% 0.5% 0.3% |
| | 0.5% 0.3% |
| Blackberry Creek Rd 64.5 0.0 \$888.26 \$385.00 \$0.00 \$0.00 \$0.00 \$1,273.26 | 0.3% |
| Brown Rd W 4.0 0.0 \$43.26 \$143.52 \$0.00 \$0.00 \$0.00 \$186.78 | |
| Browning Dr. 2.0 0.0 \$26.78 \$71.76 \$0.00 \$0.00 \$0.00 \$98.54 | |
| Burrell Rd 2.0 0.0 \$22.66 \$71.76 \$0.00 \$0.00 \$0.00 \$94.42 | 0.3% |
| Cain Rd 10.0 0.0 \$141.70 \$71.76 \$0.00 \$0.00 \$0.00 \$213.46 | 0.6% |
| Calhoun Pkwy 8.0 0.0 \$172.32 \$0.00 \$0.00 \$0.00 \$0.00 \$172.32 | 0.5% |
| Camden Rd 8.0 0.0 \$131.52 \$0.00 \$0.00 \$0.00 \$0.00 \$131.52 | 0.4% |
| Castens Dr 2.0 0.0 \$21.63 \$71.76 \$0.00 \$0.00 \$0.00 \$93.39 | 0.3% |
| Cedar Green Dr 8.0 0.0 \$90.64 \$160.00 \$0.00 \$0.00 \$0.00 \$250.64 | 0.7% |
| Cedar Hill Rd 4.0 0.0 \$43.26 \$143.52 \$0.00 \$0.00 \$0.00 \$186.78 | 0.5% |
| Chapel Hill Rd 2.0 0.0 \$25.60 \$71.76 \$0.00 \$0.00 \$0.00 \$97.36 | 0.3% |
| Cherry Ridge Cv 5.0 0.0 \$53.56 \$179.40 \$0.00 \$0.00 \$0.00 \$232.96 | 0.7% |
| Church Rd 10.0 0.0 \$139.90 \$215.28 \$0.00 \$0.00 \$0.00 \$355.18 | 1.0% |
| Church St 2.0 0.0 \$26.78 \$71.76 \$0.00 \$0.00 \$0.00 \$98.54 | 0.3% |
| Cooper Rd 2.0 0.0 \$21.63 \$71.76 \$0.00 \$0.00 \$0.00 \$93.39 | 0.3% |
| Cox Ferry Rd 4.0 0.0 \$48.12 \$80.00 \$0.00 \$0.00 \$0.00 \$128.12 | 0.4% |
| Dampeer Rd 2.0 0.0 \$21.63 \$71.76 \$0.00 \$0.00 \$0.00 \$93.39 | 0.3% |
| Davis Rd 6.0 0.0 \$64.89 \$215.28 \$0.00 \$0.00 \$0.00 \$280.17 | 0.8% |
| Deer Ridge Dr 4.0 0.0 \$45.32 \$80.00 \$0.00 \$0.00 \$0.00 \$125.32 | 0.4% |
| Deerfield Dr 4.0 0.0 \$45.32 \$80.00 \$0.00 \$0.00 \$0.00 \$125.32 | 0.4% |
| Dinkins Rd 4.0 0.0 \$43.26 \$143.52 \$0.00 \$0.00 \$0.00 \$186.78 | 0.5% |
| Dobson Ave 32.0 0.0 \$418.00 \$0.00 \$0.00 \$0.00 \$0.00 \$418.00 | 1.2% |
| Dowdle St 1.0 0.0 \$13.39 \$35.88 \$0.00 \$0.00 \$0.00 \$49.27 | 0.1% |
| Dry Creek Rd 1.0 0.0 \$13.39 \$35.88 \$0.00 \$0.00 \$0.00 \$49.27 | 0.1% |
| East Sowell Rd 10.0 0.0 \$110.25 \$383.52 \$0.00 \$0.00 \$0.00 \$493.77 | 1.4% |
| Endris Rd 2.0 0.0 \$21.63 \$71.76 \$0.00 \$0.00 \$0.00 \$93.39 | 0.3% |
| Finney Rd 8.0 0.0 \$107.12 \$287.04 \$0.00 \$0.00 \$0.00 \$394.16 | 1.1% |
| Firetower Rd 8.0 0.0 \$131.52 \$0.00 \$0.00 \$0.00 \$0.00 \$131.52 | 0.4% |
| Fowler Rd 2.0 0.0 \$21.63 \$71.76 \$0.00 \$0.00 \$0.00 \$93.39 | 0.3% |
| Francis Rd 5.0 0.0 \$53.56 \$179.40 \$0.00 \$0.00 \$0.00 \$232.96 | 0.7% |
| Fulton Street 2.0 0.0 \$26.78 \$71.76 \$0.00 \$0.00 \$0.00 \$98.54 | 0.3% |
| Germantown Rd 9.0 0.0 \$101.38 \$322.92 \$0.00 \$0.00 \$0.00 \$424.30 | 1.2% |
| Gluckstadt Rd 32.0 0.0 \$505.44 \$400.00 \$0.00 \$0.00 \$0.00 \$905.44 | 2.5% |

Cost Summary By Location

Report Dates 11/01/2016 11/29/2016
Location All Locations
Location Type All Location Types
District All Location Districts
Surface All Surface Types
Pavement All Pavement Types

| | | | | r avement All F | avement Types | | | | |
|--|----------|-----|------------|-----------------|---------------|----------|----------|------------|-------|
| | Labor Ho | | | | | | | | |
| Location | Regular | OT | Labor Cost | Eqp Cost | Mat Cost | Con Cost | Overhead | Total Cost | % |
| Goodloe Rd | 6.0 | 0.0 | \$70.17 | \$227.64 | \$0.00 | \$0.00 | \$0.00 | \$297.81 | 0.8% |
| Hart Rd | 2.0 | 0.0 | \$21.63 | \$71.76 | \$0.00 | \$0.00 | \$0.00 | \$93.39 | 0.3% |
| Harvey Crossing | 2.0 | 0.0 | \$24.06 | \$40.00 | \$0.00 | \$0.00 | \$0.00 | \$64.06 | 0.2% |
| Hines Rd | 8.0 | 0.0 | \$144.00 | \$0.00 | \$0.00 | \$0.00 | \$0.00 | \$144.00 | 0.4% |
| Holmes Hollow Ln | 6.0 | 0.0 | \$69.45 | \$215.28 | \$0.00 | \$0.00 | \$0.00 | \$284.73 | 0.8% |
| Jackson Rd | 1.0 | 0.0 | \$11.33 | \$35.88 | \$0.00 | \$0.00 | \$0.00 | \$47.21 | 0.1% |
| John Day Rd | 8.0 | 0.0 | \$95.40 | \$0.00 | \$0.00 | \$0.00 | \$0.00 | \$95.40 | 0.3% |
| Kearney Rd | 2.0 | 0.0 | \$21.63 | \$71.76 | \$0.00 | \$0.00 | \$0.00 | \$93.39 | 0.3% |
| Kemper Creek | 3.0 | 0.0 | \$33.99 | \$107.64 | \$0.00 | \$0.00 | \$0.00 | \$141.63 | 0.4% |
| Livingston Church Rd | 8.0 | 0.0 | \$151.60 | \$287.04 | \$0.00 | \$0.00 | \$0.00 | \$438.64 | 1.2% |
| Livingston Vernon Rd | 1.0 | 0.0 | \$10.30 | \$35.88 | \$0.00 | \$0.00 | \$0.00 | \$46.18 | 0.1% |
| Lottville Rd | 8.0 | 0.0 | \$95.40 | \$0.00 | \$0.00 | \$0.00 | \$0.00 | \$95.40 | 0.3% |
| Madison County Parking Lot(Fast Pack Bld | 152.0 | 0.0 | \$2,008.88 | \$680.00 | \$0.00 | \$0.00 | \$0.00 | \$2,688.88 | 7.6% |
| Madison Voting Precincts | 193.0 | 0.0 | \$3,088.12 | \$5,537.36 | \$0.00 | \$0.00 | \$0.00 | \$8,625.48 | 24.3% |
| Main St | 2.0 | 0.0 | \$25.09 | \$73.82 | \$0.00 | \$0.00 | \$0.00 | \$98.91 | 0.3% |
| Mcdonald Dr | 4.0 | 0.0 | \$50.92 | \$100.00 | \$0.00 | \$0.00 | \$0.00 | \$150.92 | 0.4% |
| Mcdonald Ln | 4.0 | 0.0 | \$50.92 | \$0.00 | \$0.00 | \$0.00 | \$0.00 | \$50.92 | 0.1% |
| Mcdonald Rd | 4.0 | 0.0 | \$43.26 | \$143.52 | \$0.00 | \$0.00 | \$0.00 | \$186.78 | 0.5% |
| Mcdougal Rd | 3.0 | 0.0 | \$33.99 | \$60.00 | \$0.00 | \$0.00 | \$0.00 | \$93.99 | 0.3% |
| Mcmillon Rd | 8.0 | 0.0 | \$101.84 | \$200.00 | \$0.00 | \$0.00 | \$0.00 | \$301.84 | 0.8% |
| Middle Rd | 3.0 | 0.0 | \$33.99 | \$60.00 | \$0.00 | \$0.00 | \$0.00 | \$93.99 | 0.3% |
| Moss Rd | 2.0 | 0.0 | \$21.63 | \$71.76 | \$0.00 | \$0.00 | \$0.00 | \$93.39 | 0.3% |
| Mt Leopard Rd | 5.0 | 0.0 | \$53.56 | \$179.40 | \$0.00 | \$0.00 | \$0.00 | \$232.96 | 0.7% |
| Muscadine Path | 10.0 | 0.0 | \$184.95 | \$0.00 | \$0.00 | \$0.00 | \$0.00 | \$184.95 | 0.5% |
| N. Railroad St | 4.0 | 0.0 | \$43.26 | \$143.52 | \$0.00 | \$0.00 | \$0.00 | \$186.78 | 0.5% |
| New Castle Rd | 8.0 | 0.0 | \$96.24 | \$280.00 | \$0.00 | \$0.00 | \$0.00 | \$376.24 | 1.1% |
| North Old Canton Rd | 6.0 | 0.0 | \$66.99 | \$240.00 | \$0.00 | \$0.00 | \$0.00 | \$306.99 | 0.9% |
| Old 51 Rd | 1.0 | 0.0 | \$11.33 | \$35.88 | \$0.00 | \$0.00 | \$0.00 | \$47.21 | 0.1% |
| Old Hwy 51 | 3.0 | 0.0 | \$33.99 | \$107.64 | \$0.00 | \$0.00 | \$0.00 | \$141.63 | 0.4% |
| Old Natchez Trace | 2.0 | 0.0 | \$26.78 | \$71.76 | \$0.00 | \$0.00 | \$0.00 | \$98.54 | 0.3% |
| Old Orchard Rd | 24.0 | 0.0 | \$292.64 | \$287.20 | \$0.00 | \$0.00 | \$0.00 | \$579.84 | 1.6% |
| Old Rice Rd | 3.0 | 0.0 | \$38.99 | \$107.64 | \$0.00 | \$0.00 | \$0.00 | \$146.63 | 0.4% |
| Old Robinson Springs Rd | 2.0 | 0.0 | \$21.63 | \$71.76 | \$0.00 | \$0.00 | \$0.00 | \$93.39 | 0.3% |
| Old Yazoo City Rd | 4.0 | 0.0 | \$43.26 | \$143.52 | \$0.00 | \$0.00 | \$0.00 | \$186.78 | 0.5% |
| Patrick Rd | 2.0 | 0.0 | \$21.63 | \$71.76 | \$0.00 | \$0.00 | \$0.00 | \$93.39 | 0.3% |
| Phillips Rd | 4.0 | 0.0 | \$43.26 | \$143.52 | \$0.00 | \$0.00 | \$0.00 | \$186.78 | 0.5% |
| Pine St | 4.0 | 0.0 | \$43.26 | \$143.52 | \$0.00 | \$0.00 | \$0.00 | \$186.78 | 0.5% |
| | | | | | | | | | |

3.0

56.0

1,056.5

0.0

0.0

0.0

\$38.99

\$778.56

\$14,527.58

Cost Summary By Location

Report Dates 11/01/2016 11/29/2016
Location All Locations
Location Type All Location Types
District All Location Districts
Surface All Surface Types
Pavement All Pavement Types

Task Type All Funds
Employee All Employees
Contractor All Contractors
Fund All Funds

| | Labor Ho | urs | | | | | | | |
|--------------------------|----------|-----|------------|----------|----------|----------|----------|------------|------|
| Location | Regular | OT | Labor Cost | Eqp Cost | Mat Cost | Con Cost | Overhead | Total Cost | % |
| Providence Dr | 8.0 | 0.0 | \$96.24 | \$160.00 | \$0.00 | \$0.00 | \$0.00 | \$256.24 | 0.7% |
| Purvis Rd | 2.0 | 0.0 | \$21.63 | \$71.76 | \$0.00 | \$0.00 | \$0.00 | \$93.39 | 0.3% |
| Rankin Rd | 2.0 | 0.0 | \$21.63 | \$71.76 | \$0.00 | \$0.00 | \$0.00 | \$93.39 | 0.3% |
| Ratliff Ferry Rd | 24.0 | 0.0 | \$288.72 | \$840.00 | \$0.00 | \$0.00 | \$0.00 | \$1,128.72 | 3.2% |
| Richton Rd | 8.0 | 0.0 | \$101.84 | \$200.00 | \$0.00 | \$0.00 | \$0.00 | \$301.84 | 0.8% |
| Robinson Rd | 2.0 | 0.0 | \$21.63 | \$71.76 | \$0.00 | \$0.00 | \$0.00 | \$93.39 | 0.3% |
| Robinson Springs Rd Ext | 2.0 | 0.0 | \$25.60 | \$71.76 | \$0.00 | \$0.00 | \$0.00 | \$97.36 | 0.3% |
| Rocks Rd | 2.0 | 0.0 | \$26.19 | \$71.76 | \$0.00 | \$0.00 | \$0.00 | \$97.95 | 0.3% |
| Rocky Hill Rd | 8.0 | 0.0 | \$151.60 | \$287.04 | \$0.00 | \$0.00 | \$0.00 | \$438.64 | 1.2% |
| Ross Rd | 2.0 | 0.0 | \$21.63 | \$71.76 | \$0.00 | \$0.00 | \$0.00 | \$93.39 | 0.3% |
| Shady Grove Rd | 14.0 | 0.0 | \$175.42 | \$271.76 | \$0.00 | \$0.00 | \$0.00 | \$447.18 | 1.3% |
| Shop | 6.0 | 0.0 | \$66.66 | \$240.00 | \$0.00 | \$0.00 | \$0.00 | \$306.66 | 0.9% |
| Sims Rd | 1.0 | 0.0 | \$13.39 | \$35.88 | \$0.00 | \$0.00 | \$0.00 | \$49.27 | 0.1% |
| South Deerfield Dr | 8.0 | 0.0 | \$120.00 | \$600.00 | \$0.00 | \$0.00 | \$0.00 | \$720.00 | 2.0% |
| Stokes Rd | 2.0 | 0.0 | \$25.60 | \$71.76 | \$0.00 | \$0.00 | \$0.00 | \$97.36 | 0.3% |
| Stout Rd | 8.0 | 0.0 | \$100.96 | \$200.00 | \$0.00 | \$0.00 | \$0.00 | \$300.96 | 0.8% |
| Stribling Rd | 2.0 | 0.0 | \$26.78 | \$71.76 | \$0.00 | \$0.00 | \$0.00 | \$98.54 | 0.3% |
| Stribling Road Extension | 6.0 | 0.0 | \$67.39 | \$215.28 | \$0.00 | \$0.00 | \$0.00 | \$282.67 | 0.8% |
| Sugar Hill St | 4.0 | 0.0 | \$46.78 | \$151.76 | \$0.00 | \$0.00 | \$0.00 | \$198.54 | 0.6% |
| Third St | 1.0 | 0.0 | \$11.70 | \$37.94 | \$0.00 | \$0.00 | \$0.00 | \$49.64 | 0.1% |
| Truitt Rd | 2.0 | 0.0 | \$21.63 | \$71.76 | \$0.00 | \$0.00 | \$0.00 | \$93.39 | 0.3% |
| Tyler Ln | 4.0 | 0.0 | \$50.92 | \$100.00 | \$0.00 | \$0.00 | \$0.00 | \$150.92 | 0.4% |
| Village Cir | 28.0 | 0.0 | \$412.66 | \$640.00 | \$0.00 | \$0.00 | \$0.00 | \$1,052.66 | 3.0% |
| Virgin Mary Rd | 2.0 | 0.0 | \$26.78 | \$71.76 | \$0.00 | \$0.00 | \$0.00 | \$98.54 | 0.3% |
| Virlilia Rd | 28.0 | 0.0 | \$439.00 | \$143.52 | \$0.00 | \$0.00 | \$0.00 | \$582.52 | 1.6% |
| W Sowell Rd | 2.0 | 0.0 | \$22.66 | \$71.76 | \$0.00 | \$0.00 | \$0.00 | \$94.42 | 0.3% |
| Way Cir | 3.0 | 0.0 | \$33.99 | \$107.64 | \$0.00 | \$0.00 | \$0.00 | \$141.63 | 0.4% |
| Way Rd | 2.0 | 0.0 | \$21.63 | \$71.76 | \$0.00 | \$0.00 | \$0.00 | \$93.39 | 0.3% |
| Whiddon Rd | 4.0 | 0.0 | \$43.26 | \$143.52 | \$0.00 | \$0.00 | \$0.00 | \$186.78 | 0.5% |
| Williams Rd | 2.0 | 0.0 | \$21.63 | \$71.76 | \$0.00 | \$0.00 | \$0.00 | \$93.39 | 0.3% |
| Winchester Dr. PVT | 2.0 | 0.0 | \$26.78 | \$71.76 | \$0.00 | \$0.00 | \$0.00 | \$98.54 | 0.3% |
| | | | | | | | | | |

\$107.64

\$400.00

\$21,002.56

\$0.00

\$0.00

\$0.00

\$0.00

\$0.00

\$0.00

\$0.00

\$0.00

\$0.00

107

Woods Rd

Locations:

Yard

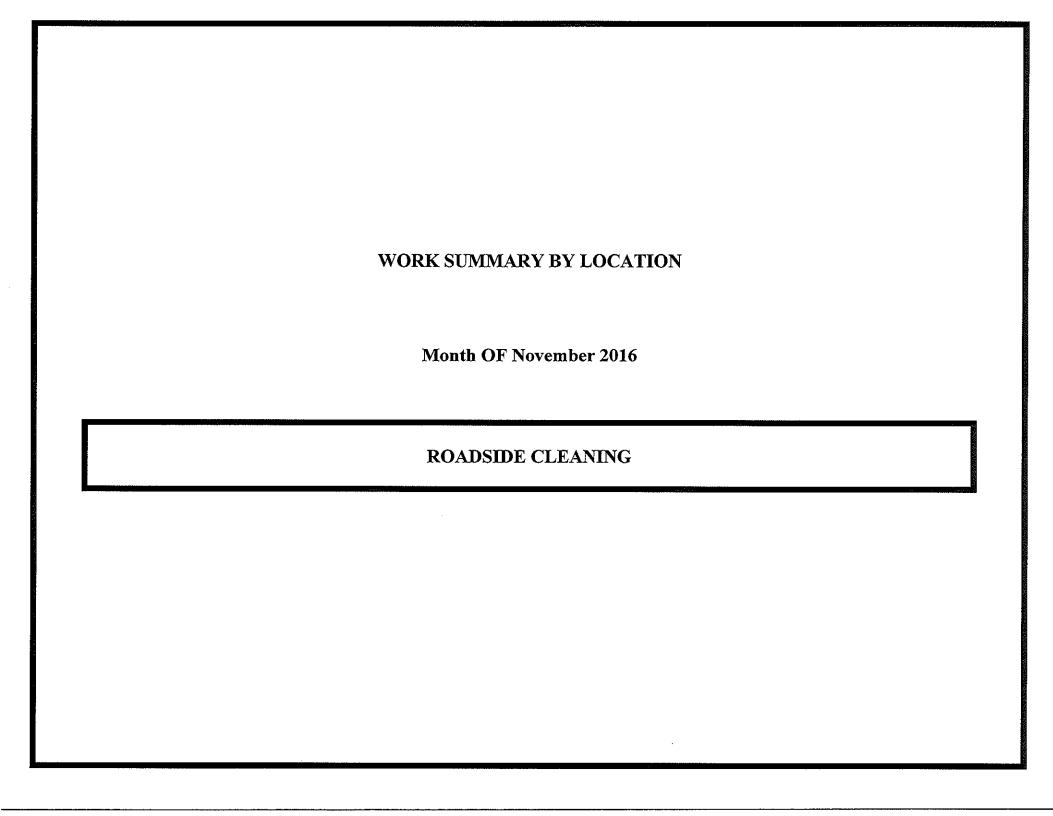
0.4%

3.3%

\$146.63

\$1,178.56

\$35,530.14



Cost Summary By Location

Report Dates 11/01/2016 11/29/2016

Location All Locations

Location Type All Location Types

District All Location Districts

Surface All Surface Types

Pavement All Pavement Types

| Labor Hours | |
|-------------|--|
|-------------|--|

| Location | Regular | OT | Labor Cost | Eqp Cost | Mat Cost | Con Cost | Overhead | Total Cost | % |
|---------------------|---------|-----|------------|----------|----------|----------|----------|------------|------|
| 4 H Club Rd | 1.0 | 0.0 | \$11.00 | \$7.00 | \$0.00 | \$0.00 | \$0.00 | \$18.00 | 0.3% |
| Acy Minter Rd | 1.0 | 0.0 | \$11.00 | \$7.00 | \$0.00 | \$0.00 | \$0.00 | \$18.00 | 0.3% |
| Aulenbrock Drive | 1.0 | 0.0 | \$11.00 | \$35.88 | \$0.00 | \$0.00 | \$0.00 | \$46.88 | 0.9% |
| Avondale Rd | 2.0 | 0.0 | \$22.00 | \$42.88 | \$0.00 | \$0.00 | \$0.00 | \$64.88 | 1.3% |
| Beaver Bend | 4.0 | 0.0 | \$44.66 | \$28.00 | \$0.00 | \$0.00 | \$0.00 | \$72.66 | 1.4% |
| Bracey Rd | 1.0 | 0.0 | \$11.00 | \$35.88 | \$0.00 | \$0.00 | \$0.00 | \$46.88 | 0.9% |
| Brookville Rd | 2.0 | 0.0 | \$22.33 | \$14.00 | \$0.00 | \$0.00 | \$0.00 | \$36.33 | 0.7% |
| Brown Cir | 1.0 | 0.0 | \$11.00 | \$7.00 | \$0.00 | \$0.00 | \$0.00 | \$18.00 | 0.3% |
| Brown Dr | 4.0 | 0.0 | \$44.66 | \$143.52 | \$0.00 | \$0.00 | \$0.00 | \$188.18 | 3.6% |
| Calhoun Pkwy | 2.0 | 0.0 | \$22.00 | \$14.00 | \$0.00 | \$0.00 | \$0.00 | \$36.00 | 0.7% |
| Cedar Grove Ln | 1.0 | 0.0 | \$11.00 | \$35.88 | \$0.00 | \$0.00 | \$0.00 | \$46.88 | 0.9% |
| Cedar Hill Rd | 2.0 | 0.0 | \$22.33 | \$0.00 | \$0.00 | \$0.00 | \$0.00 | \$22.33 | 0.4% |
| Center St | 3.0 | 0.0 | \$33.99 | \$21.00 | \$0.00 | \$0.00 | \$0.00 | \$54.99 | 1.1% |
| Church Rd | 2.0 | 0.0 | \$22.00 | \$14.00 | \$0.00 | \$0.00 | \$0.00 | \$36.00 | 0.7% |
| Circus St | 4.0 | 0.0 | \$44.99 | \$56.88 | \$0.00 | \$0.00 | \$0.00 | \$101.87 | 2.0% |
| Cloverleaf Dr | 2.0 | 0.0 | \$22.00 | \$14.00 | \$0.00 | \$0.00 | \$0.00 | \$36.00 | 0.7% |
| Compress St | 2.0 | 0.0 | \$22.33 | \$0.00 | \$0.00 | \$0.00 | \$0.00 | \$22.33 | 0.4% |
| Dampeer Rd | 2.0 | 0.0 | \$22.00 | \$71.76 | \$0.00 | \$0.00 | \$0.00 | \$93.76 | 1.8% |
| Davis Crossing Rd | 2.0 | 0.0 | \$22.33 | \$0.00 | \$0.00 | \$0.00 | \$0.00 | \$22.33 | 0.4% |
| Dixon Dr | 2.0 | 0.0 | \$22.00 | \$71.76 | \$0.00 | \$0.00 | \$0.00 | \$93.76 | 1.8% |
| Dowdle St | 2.0 | 0.0 | \$22.33 | \$14.00 | \$0.00 | \$0.00 | \$0.00 | \$36.33 | 0.7% |
| East Sowell Rd | 2.0 | 0.0 | \$22.00 | \$42.88 | \$0.00 | \$0.00 | \$0.00 | \$64.88 | 1.3% |
| Finney Rd | 12.0 | 0.0 | \$133.98 | \$257.28 | \$0.00 | \$0.00 | \$0.00 | \$391.26 | 7.5% |
| Firetower Rd | 1.0 | 0.0 | \$11.00 | \$35.88 | \$0.00 | \$0.00 | \$0.00 | \$46.88 | 0.9% |
| Fox Hollow | 4.0 | 0.0 | \$44.66 | \$28.00 | \$0.00 | \$0.00 | \$0.00 | \$72.66 | 1.4% |
| Garrett Rd | 1.0 | 0.0 | \$11.00 | \$7.00 | \$0.00 | \$0.00 | \$0.00 | \$18.00 | 0.3% |
| Gluckstadt Rd | 2.0 | 0.0 | \$22.00 | \$71.76 | \$0.00 | \$0.00 | \$0.00 | \$93.76 | 1.8% |
| Goodloe Rd | 3.0 | 0.0 | \$33.00 | \$78.76 | \$0.00 | \$0.00 | \$0.00 | \$111.76 | 2.2% |
| Green Acres Dr | 1.0 | 0.0 | \$11.00 | \$7.00 | \$0.00 | \$0.00 | \$0.00 | \$18.00 | 0.3% |
| Green Oak Ln | 2.0 | 0.0 | \$22.66 | \$14.00 | \$0.00 | \$0.00 | \$0.00 | \$36.66 | 0.7% |
| Heindl Rd | 7.0 | 0.0 | \$78.65 | \$49.00 | \$0.00 | \$0.00 | \$0.00 | \$127.65 | 2.5% |
| Hunt Ave | 2.0 | 0.0 | \$22.33 | \$0.00 | \$0.00 | \$0.00 | \$0.00 | \$22.33 | 0.4% |
| Industrial Dr | 2.0 | 0.0 | \$22.00 | \$42.88 | \$0.00 | \$0.00 | \$0.00 | \$64.88 | 1.3% |
| Industrial Dr N | 2.0 | 0.0 | \$22.00 | \$14.00 | \$0.00 | \$0.00 | \$0.00 | \$36.00 | 0.7% |
| James Ave | 0.5 | 0.0 | \$5.67 | \$3.50 | \$0.00 | \$0.00 | \$0.00 | \$9.17 | 0.2% |
| Jewel Williams Blvd | 3.0 | 0.0 | \$33.33 | \$78.76 | \$0.00 | \$0.00 | \$0.00 | \$112.09 | 2.2% |
| John Day Rd | 1.0 | 0.0 | \$11.00 | \$7.00 | \$0.00 | \$0.00 | \$0.00 | \$18.00 | 0.3% |

Cost Summary By Location

Report Dates 11/01/2016 11/29/2016

Location All Locations

Location Type All Location Types

District All Location Districts

Surface All Surface Types

Pavement All Pavement Types

Task Road Side Cleaning
Task Type All Funds
Employee All Employees
Contractor All Contractors
Fund All Funds

| La | bor | Hours |
|----|-----|-------|
|----|-----|-------|

| | Labor no | | | | | | | | |
|-------------------------|----------|-----|------------|----------|----------|----------|----------|------------|----------|
| Location | Regular | OT | Labor Cost | Eqp Cost | Mat Cost | Con Cost | Overhead | Total Cost | <u>%</u> |
| King Ranch Rd | 2.0 | 0.0 | \$22.33 | \$14.00 | \$0.00 | \$0.00 | \$0.00 | \$36.33 | 0.7% |
| Lee Rd | 2.0 | 0.0 | \$22.00 | \$42.88 | \$0.00 | \$0.00 | \$0.00 | \$64.88 | 1.3% |
| Lottville Rd | 1.0 | 0.0 | \$11.00 | \$7.00 | \$0.00 | \$0.00 | \$0.00 | \$18.00 | 0.3% |
| Lovelace Lane | 1.0 | 0.0 | \$11.00 | \$7.00 | \$0.00 | \$0.00 | \$0.00 | \$18.00 | 0.3% |
| Matthews Dr | 1.0 | 0.0 | \$11.17 | \$7.00 | \$0.00 | \$0.00 | \$0.00 | \$18.17 | 0.4% |
| Miggins Rd | 1.0 | 0.0 | \$11.00 | \$7.00 | \$0.00 | \$0.00 | \$0.00 | \$18.00 | 0.3% |
| N. Railroad St | 1.0 | 0.0 | \$11.00 | \$7.00 | \$0.00 | \$0.00 | \$0.00 | \$18.00 | 0.3% |
| North Oak Dr | 1.0 | 0.0 | \$11.33 | \$7.00 | \$0.00 | \$0.00 | \$0.00 | \$18.33 | 0.4% |
| Oak Trail | 2.0 | 0.0 | \$22.33 | \$14.00 | \$0.00 | \$0.00 | \$0.00 | \$36.33 | 0.7% |
| Oil Mill Quarters Rd | 3.0 | 0.0 | \$33.66 | \$21.00 | \$0.00 | \$0.00 | \$0.00 | \$54.66 | 1.1% |
| Old Jackson Rd | 6.0 | 0.0 | \$66.66 | \$157.52 | \$0.00 | \$0.00 | \$0.00 | \$224.18 | 4.3% |
| Pace St | 8.0 | 0.0 | \$89.32 | \$258.16 | \$0.00 | \$0.00 | \$0.00 | \$347.48 | 6.7% |
| Pat Luckett Rd | 1.0 | 0.0 | \$11.00 | \$7.00 | \$0.00 | \$0.00 | \$0.00 | \$18.00 | 0.3% |
| Permenter Rd | 1.0 | 0.0 | \$11.00 | \$7.00 | \$0.00 | \$0.00 | \$0.00 | \$18.00 | 0.3% |
| Pine Grove Rd | 2.0 | 0.0 | \$22.00 | \$71.76 | \$0.00 | \$0.00 | \$0.00 | \$93.76 | 1.8% |
| Planters Point Dr | 2.0 | 0.0 | \$22.33 | \$14.00 | \$0.00 | \$0.00 | \$0.00 | \$36.33 | 0.7% |
| Providence Dr | 1.0 | 0.0 | \$11.00 | \$7.00 | \$0.00 | \$0.00 | \$0.00 | \$18.00 | 0.3% |
| Rankin Rd | 2.0 | 0.0 | \$22.00 | \$71.76 | \$0.00 | \$0.00 | \$0.00 | \$93.76 | 1.8% |
| Renfroe Rd | 1.0 | 0.0 | \$11.00 | \$7.00 | \$0.00 | \$0.00 | \$0.00 | \$18.00 | 0.3% |
| Robinson Rd | 2.0 | 0.0 | \$22.00 | \$42.88 | \$0.00 | \$0.00 | \$0.00 | \$64.88 | 1.3% |
| Saw Mill Quarters | 4.0 | 0.0 | \$44.00 | \$143.52 | \$0.00 | \$0.00 | \$0.00 | \$187.52 | 3.6% |
| Second St | 2.0 | 0.0 | \$22.33 | \$14.00 | \$0.00 | \$0.00 | \$0.00 | \$36.33 | 0.7% |
| Smith Carr Rd | 2.0 | 0.0 | \$22.00 | \$42.88 | \$0.00 | \$0.00 | \$0.00 | \$64.88 | 1.3% |
| South Deerfield Dr | 6.0 | 0.0 | \$66.99 | \$28.00 | \$0.00 | \$0.00 | \$0.00 | \$94.99 | 1.8% |
| St Charles Ave | 2.0 | 0.0 | \$22.33 | \$0.00 | \$0.00 | \$0.00 | \$0.00 | \$22.33 | 0.4% |
| St Charles St | 2.0 | 0.0 | \$22.33 | \$0.00 | \$0.00 | \$0.00 | \$0.00 | \$22.33 | 0.4% |
| Striblng Road Extension | 1.0 | 0.0 | \$11.00 | \$35.88 | \$0.00 | \$0.00 | \$0.00 | \$46.88 | 0.9% |
| Strong Rd | 1.0 | 0.0 | \$11.00 | \$35.88 | \$0.00 | \$0.00 | \$0.00 | \$46.88 | 0.9% |
| Sugar Hill St | 2.0 | 0.0 | \$22.33 | \$14.00 | \$0.00 | \$0.00 | \$0.00 | \$36.33 | 0.7% |
| Sweet Wright Rd | 1.0 | 0.0 | \$11.00 | \$7.00 | \$0.00 | \$0.00 | \$0.00 | \$18.00 | 0.3% |
| Third Ave | 1.0 | 0.0 | \$11.00 | \$35.88 | \$0.00 | \$0.00 | \$0.00 | \$46.88 | 0.9% |
| Third St | 7.5 | 0.0 | \$83.82 | \$225.78 | \$0.00 | \$0.00 | \$0.00 | \$309.60 | 6.0% |
| Traceview Rd | 2.0 | 0.0 | \$22.33 | \$0.00 | \$0.00 | \$0.00 | \$0.00 | \$22.33 | 0.4% |
| Virgin Mary Rd | 1.0 | 0.0 | \$11.00 | \$7.00 | \$0.00 | \$0.00 | \$0.00 | \$18.00 | 0.3% |
| Virlilia Rd | 6.0 | 0.0 | \$66.99 | \$215.28 | \$0.00 | \$0.00 | \$0.00 | \$282.27 | 5.4% |
| W Sowell Rd | 2.0 | 0.0 | \$22.00 | \$14.00 | \$0.00 | \$0.00 | \$0.00 | \$36.00 | 0.7% |
| Way Rd | 6.0 | 0.0 | \$66.99 | \$42.00 | \$0.00 | \$0.00 | \$0.00 | \$108.99 | 2.1% |
| | | | | | | | | | |

Cost Summary By Location

Report Dates 11/01/2016 11/29/2016
Location All Locations
Location Type All Location Types
District All Location Districts
Surface All Surface Types
Pavement All Pavement Types

Task Road Side Cleaning
Task Type All Funds
Employee All Employees
Contractor All Contractors
Fund All Funds

| | | Labor Ho | urs | | | | | | | |
|-------------------|----|----------|-----|------------|------------|----------|----------|----------|-------------------|------|
| Location | | Regular | OT | Labor Cost | Eqp Cost | Mat Cost | Con Cost | Overhead | Total Cost | % |
| Weisenberger Rd | | 2.0 | 0.0 | \$22.00 | \$14.00 | \$0.00 | \$0.00 | \$0.00 | \$36.00 | 0.7% |
| WestFalen Dr | | 1.0 | 0.0 | \$11.00 | \$35.88 | \$0.00 | \$0.00 | \$0.00 | \$46.88 | 0.9% |
| Willie Burrell Dr | | 1.0 | 0.0 | \$11.00 | \$7.00 | \$0.00 | \$0.00 | \$0.00 | \$18.00 | 0.3% |
| Yandell Rd | | 2.0 | 0.0 | \$22.00 | \$71.76 | \$0.00 | \$0.00 | \$0.00 | \$93.76 | 1.8% |
| Locations: | 78 | 184.0 | 0.0 | \$2,044.79 | \$3,139.84 | \$0.00 | \$0.00 | \$0.00 | \$5,184.63 | |

Cost Summary By Location

Report Dates 11/01/2016 11/29/2016
Location All Locations
Location Type All Location Types
District All Location Districts
Surface All Surface Types
Pavement All Pavement Types

| | Labor Ho | | | | | | | | |
|--------------------|----------|-----|------------|----------|----------|----------|----------|------------|------|
| Location | Regular | OT | Labor Cost | Eqp Cost | Mat Cost | Con Cost | Overhead | Total Cost | % |
| Adams Ln | 1.0 | 0.0 | \$17.16 | \$50.00 | \$0.00 | \$0.00 | \$0.00 | \$67.16 | 0.9% |
| Ashbrooke Blvd | 1.0 | 0.0 | \$17.16 | \$50.00 | \$0.00 | \$0.00 | \$0.00 | \$67.16 | 0.9% |
| Audubon Woods | 2.0 | 0.0 | \$34.32 | \$100.00 | \$0.00 | \$0.00 | \$0.00 | \$134.32 | 1.7% |
| Beaufort Cir | 1.0 | 0.0 | \$17.16 | \$50.00 | \$0.00 | \$0.00 | \$0.00 | \$67.16 | 0.9% |
| Bell Pointe | 2.0 | 0.0 | \$34.32 | \$100.00 | \$0.00 | \$0.00 | \$0.00 | \$134.32 | 1.7% |
| Belle Pointe Cir | 3.0 | 0.0 | \$51.48 | \$150.00 | \$0.00 | \$0.00 | \$0.00 | \$201.48 | 2.6% |
| Blackberry Cv | 1.0 | 0.0 | \$17.16 | \$50.00 | \$0.00 | \$0.00 | \$0.00 | \$67.16 | 0.9% |
| Cedar Hill Rd | 8.0 | 0.0 | \$137.28 | \$400.00 | \$0.00 | \$0.00 | \$0.00 | \$537.28 | 6.9% |
| Cedar St | 1.0 | 0.0 | \$17.16 | \$50.00 | \$0.00 | \$0.00 | \$0.00 | \$67.16 | 0.9% |
| Center St | 1.0 | 0.0 | \$17.16 | \$50.00 | \$0.00 | \$0.00 | \$0.00 | \$67.16 | 0.9% |
| Channing Cir | 1.0 | 0.0 | \$17.16 | \$50.00 | \$0.00 | \$0.00 | \$0.00 | \$67.16 | 0.9% |
| Chapel Hill Rd | 1.0 | 0.0 | \$17.16 | \$50.00 | \$0.00 | \$0.00 | \$0.00 | \$67.16 | 0.9% |
| Church Hill Pl | 3.0 | 0.0 | \$51.48 | \$150.00 | \$0.00 | \$0.00 | \$0.00 | \$201.48 | 2.6% |
| Church Rd | 2.0 | 0.0 | \$34.32 | \$100.00 | \$0.00 | \$0.00 | \$0.00 | \$134.32 | 1.7% |
| Clarkdell Rd | 3.0 | 0.0 | \$51.48 | \$150.00 | \$0.00 | \$0.00 | \$0.00 | \$201.48 | 2.6% |
| Coker Rd | 1.0 | 0.0 | \$18.90 | \$50.00 | \$0.00 | \$0.00 | \$0.00 | \$68.90 | 0.9% |
| Cove Ln | 2.0 | 0.0 | \$34.32 | \$100.00 | \$0.00 | \$0.00 | \$0.00 | \$134.32 | 1.7% |
| Crabapple Gr | 2.0 | 0.0 | \$34.32 | \$100.00 | \$0.00 | \$0.00 | \$0.00 | \$134.32 | 1.7% |
| Creekside Dr | 4.0 | 0.0 | \$68.64 | \$200.00 | \$0.00 | \$0.00 | \$0.00 | \$268.64 | 3.4% |
| Dover Ln | 2.0 | 0.0 | \$34.32 | \$100.00 | \$0.00 | \$0.00 | \$0.00 | \$134.32 | 1.7% |
| Ellis Rd | 1.0 | 0.0 | \$17.16 | \$50.00 | \$0.00 | \$0.00 | \$0.00 | \$67.16 | 0.9% |
| Farmers Row | 2.0 | 0.0 | · \$34.32 | \$100.00 | \$0.00 | \$0.00 | \$0.00 | \$134.32 | 1.7% |
| Grayhawk Pkwy | 2.0 | 0.0 | \$34.32 | \$100.00 | \$0.00 | \$0.00 | \$0.00 | \$134.32 | 1.7% |
| Greens Crossing Rd | 1.0 | 0.0 | \$17.16 | \$50.00 | \$0.00 | \$0.00 | \$0.00 | \$67.16 | 0.9% |
| Gunter Rd | 1.0 | 0.0 | \$17.16 | \$50.00 | \$0.00 | \$0.00 | \$0.00 | \$67.16 | 0.9% |
| Hanging Moss Ln | 2.0 | 0.0 | \$34.32 | \$100.00 | \$0.00 | \$0.00 | \$0.00 | \$134.32 | 1.7% |
| Harbor Rd | 1.0 | 0.0 | \$17.16 | \$50.00 | \$0.00 | \$0.00 | \$0.00 | \$67.16 | 0.9% |
| Lake Ridge Cir | 2.0 | 0.0 | \$34.32 | \$100.00 | \$0.00 | \$0.00 | \$0.00 | \$134.32 | 1.7% |
| Lakefield Run | 2.0 | 0.0 | \$34.32 | \$100.00 | \$0.00 | \$0.00 | \$0.00 | \$134.32 | 1.7% |
| Lakeshore Dr | 1.0 | 0.0 | \$18.90 | \$50.00 | \$0.00 | \$0.00 | \$0.00 | \$68.90 | 0.9% |
| Lakeview Ct | 1.0 | 0.0 | \$18.90 | \$50.00 | \$0.00 | \$0.00 | \$0.00 | \$68.90 | 0.9% |
| Laura Dr | 1.0 | 0.0 | \$17.16 | \$50.00 | \$0.00 | \$0.00 | \$0.00 | \$67.16 | 0.9% |
| Lorman Ln | 1.0 | 0.0 | \$18.90 | \$50.00 | \$0.00 | \$0.00 | \$0.00 | \$68.90 | 0.9% |
| Magnolia St | 1.0 | 0.0 | \$17.16 | \$50.00 | \$0.00 | \$0.00 | \$0.00 | \$67.16 | 0.9% |
| Mason Way | 2.0 | 0.0 | \$34.32 | \$100.00 | \$0.00 | \$0.00 | \$0.00 | \$134.32 | 1.7% |
| Mcdougal Rd | 1.0 | 0.0 | \$18.90 | \$50.00 | \$0.00 | \$0.00 | \$0.00 | \$68.90 | 0.9% |
| Middlefield Dr | 1.0 | 0.0 | \$17.16 | \$50.00 | \$0.00 | \$0.00 | \$0.00 | \$67.16 | 0.9% |
| | | | | | | | | | |

Cost Summary By Location

Report Dates 11/01/2016 11/29/2016
Location All Locations
Location Type All Location Types
District All Location Districts
Surface All Surface Types
Pavement All Pavement Types

Task Limb Pickup
Task Type All Funds
Employee All Employees
Contractor All Contractors
Fund All Funds

| | Labor Ho | urs | | | | | | | |
|-------------------------|----------|-----|------------|----------|----------|----------|----------|-------------------|------|
| Location | Regular | OT | Labor Cost | Eqp Cost | Mat Cost | Con Cost | Overhead | Total Cost | % |
| Moss Rd | 2.0 | 0.0 | \$34.32 | \$100.00 | \$0.00 | \$0.00 | \$0.00 | \$134.32 | 1.7% |
| Normandy Cir | 2.0 | 0.0 | \$34.32 | \$100.00 | \$0.00 | \$0.00 | \$0.00 | \$134.32 | 1.7% |
| North Deerfield Dr | 1.0 | 0.0 | \$17.16 | \$50.00 | \$0.00 | \$0.00 | \$0.00 | \$67.16 | 0.9% |
| North Old Canton Rd | 1.0 | 0.0 | \$18.90 | \$50.00 | \$0.00 | \$0.00 | \$0.00 | \$68.90 | 0.9% |
| Old Canton Rd | 1.0 | 0.0 | \$17.16 | \$50.00 | \$0.00 | \$0.00 | \$0.00 | \$67.16 | 0.9% |
| Old Hwy 16 | 1.0 | 0.0 | \$17.16 | \$50.00 | \$0.00 | \$0.00 | \$0.00 | \$67.16 | 0.9% |
| Old Natchez Trace | 1.0 | 0.0 | \$17.16 | \$50.00 | \$0.00 | \$0.00 | \$0.00 | \$67.16 | 0.9% |
| Pat Luckett Rd | 1.0 | 0.0 | \$17.16 | \$50.00 | \$0.00 | \$0.00 | \$0.00 | \$67.16 | 0.9% |
| Pembroke Cir | 3.0 | 0.0 | \$51.48 | \$150.00 | \$0.00 | \$0.00 | \$0.00 | \$201.48 | 2.6% |
| Pine Ridge Dr | 2.0 | 0.0 | \$34.32 | \$100.00 | \$0.00 | \$0.00 | \$0.00 | \$134.32 | 1.7% |
| Pine St | 2.0 | 0.0 | \$34.32 | \$100.00 | \$0.00 | \$0.00 | \$0.00 | \$134,32 | 1.7% |
| Pisgah Bottom Rd | 1.0 | 0.0 | \$17.16 | \$50.00 | \$0.00 | \$0.00 | \$0.00 | \$67.16 | 0.9% |
| Plantation Dr | 2.0 | 0.0 | \$34.32 | \$100.00 | \$0.00 | \$0.00 | \$0.00 | \$134.32 | 1.7% |
| Planters Row | 1.0 | 0.0 | \$17.16 | \$50.00 | \$0.00 | \$0.00 | \$0.00 | \$67.16 | 0.9% |
| Ragsdale Rd | 2.0 | 0.0 | \$34.32 | \$100.00 | \$0.00 | \$0.00 | \$0.00 | \$134.32 | 1.7% |
| Ramage Rd | 1.0 | 0.0 | \$17.16 | \$50.00 | \$0.00 | \$0.00 | \$0.00 | \$67.16 | 0.9% |
| Reid Rd E | 1.0 | 0.0 | \$17.16 | \$50.00 | \$0.00 | \$0.00 | \$0.00 | \$67.16 | 0.9% |
| Robinson Springs Rd Ext | 1.0 | 0.0 | \$17.16 | \$50.00 | \$0.00 | \$0.00 | \$0.00 | \$67.16 | 0.9% |
| Rocky Hill Rd | 3.0 | 0.0 | \$51.48 | \$150.00 | \$0.00 | \$0.00 | \$0.00 | \$201.48 | 2.6% |
| Sharon Rd | 5.0 | 0.0 | \$85.80 | \$250.00 | \$0.00 | \$0.00 | \$0.00 | \$335.80 | 4.3% |
| Sharpe Rd | 5.0 | 0.0 | \$85.80 | \$250.00 | \$0.00 | \$0.00 | \$0.00 | \$335.80 | 4.3% |
| St Davids Way | 1.0 | 0.0 | \$18.90 | \$50.00 | \$0.00 | \$0.00 | \$0.00 | \$68.90 | 0.9% |
| Steels Pointe | 1.0 | 0.0 | \$17.16 | \$50.00 | \$0.00 | \$0.00 | \$0.00 | \$67.16 | 0.9% |
| Sycamore Ridge | 1.0 | 0.0 | \$17.16 | \$50.00 | \$0.00 | \$0.00 | \$0.00 | \$67.16 | 0.9% |
| Tanglewood Dr | 1.0 | 0.0 | \$17.16 | \$50.00 | \$0.00 | \$0.00 | \$0.00 | \$67.16 | 0.9% |
| Twin Cedars Dr | 1.0 | 0.0 | \$17.16 | \$50.00 | \$0.00 | \$0.00 | \$0.00 | \$67.16 | 0.9% |
| Way Rd | 5.0 | 0.0 | \$85.80 | \$250.00 | \$0.00 | \$0.00 | \$0.00 | \$335.80 | 4.3% |
| Woods Rd | 2.0 | 0.0 | \$34.32 | \$100.00 | \$0.00 | \$0.00 | \$0.00 | \$134.32 | 1.7% |

\$5,800.00

\$0.00

\$0.00

\$0.00

Locations:

65

116.0

0.0

\$2,002.74

\$7,802.74

Cost Summary By Location

Report Dates 11/01/2016 11/30/2016

Location All Locations
Location Type All Location Types

District All Location Districts

Surface All Surface Types
Pavement All Pavement Types

Task Emergency Call Out

Task Type All Funds
Employee All Employees
Contractor All Contractors
Fund All Funds

| Labor Ho | ours |
|----------|------|
|----------|------|

| Location | Regular | OT | Labor Cost | Eqp Cost | Mat Cost | Con Cost | Overhead | Total Cost | % |
|----------------|---------|-----|------------|------------|----------|----------|----------|-------------------|-------|
| Cedar Hill Rd | 7.0 | 0.0 | \$104.83 | \$200.14 | \$0.00 | \$0.00 | \$0.00 | \$304.97 | 17.1% |
| John Day Rd | 2.0 | 0.0 | \$27.95 | \$72.94 | \$0.00 | \$0.00 | \$0.00 | \$100.89 | 5.7% |
| Robinson Rd | 2.0 | 0.0 | \$27.95 | \$110.44 | \$0.00 | \$0.00 | \$0.00 | \$138.39 | 7.8% |
| Sharon Rd | 3.0 | 0.0 | \$41.93 | \$53.82 | \$0.00 | \$0.00 | \$0.00 | \$95.75 | 5.4% |
| Truitt Rd | 28.0 | 0.0 | \$399.36 | \$643.52 | \$0.00 | \$0.00 | \$0.00 | \$1,042.88 | 58.5% |
| Virgin Mary Rd | 2.0 | 0.0 | \$27.95 | \$72.94 | \$0.00 | \$0.00 | \$0.00 | \$100.89 | 5.7% |
| Locations: 6 | 44.0 | 0.0 | \$629.96 | \$1,153.80 | \$0.00 | \$0.00 | \$0.00 | \$1,783,76 | |

December 1, 2016 1